Chapter 7 Transport

The notified proposal is amended by our decision as follows.

Decision text from earlier decisions is shown in black text.

Text in blue is the decision text for the Central City proposal only.

Please note, to ensure clarity and certainty of provisions, and consistency with the Plan's drafting style, a number of changes have been made to our earlier decisions. These changes are not identified as it has not been practical to do so.

Independent Hearings Panel

Chapter 7 Transport

7.1 Introduction

This introduction is to assist the lay reader to understand how this chapter works and what it applies to. It is not an aid to interpretation in a legal sense.

This chapter relates to transport requirements for all activities that occur throughout the District and to activities within the Transport Zone. Objectives, policies, rules, standards and assessment criteria relating to transport are provided that are not zone specific, as well specific provisions for the Transport Zone. This approach is informed by national and regional planning documents, but in particular the Canterbury Regional Policy Statement.

Functioning transport networks and transport modes are essential facilities and services that assist meet the needs of people and communities and promote the efficient functioning of the District. The land transport network therefore forms an important component of the physical resources of the District.

The provisions in this chapter give effect to the Chapter 3 Strategic Directions objectives.

7.2 Objectives and policies [Drafting clarity and consistency may be considered further by the Panel]

7.2.1 Objective — Integrated transport system for Christchurch District

- a. An integrated transport system for Christchurch District:
 - i. that is safe and efficient for all transport modes;
 - ii. that is responsive to the current recovery needs, future needs, and enables economic development, in particular an accessible Central City able to accommodate projected population growth;
 - iii. that supports safe, healthy and liveable communities by maximising integration with land use;
 - iv. that reduces dependency on private motor vehicles and promotes the use of public and active transport;
 - v. managed using the one network approach.

7.2.1.1 Policy – Establishment of a road classification system

a. Identify a road network that connects people and places and recognises different access and movement functions for all people and transport modes, whilst:

Independent Hearings Panel

Christchurch Replacement District Plan

i. supporting the safe and efficient operation of the transport network;

Central City

- ii. providing for public places in accordance with the function of the road to enable community activities including opportunities for people to interact and spend time,
- iii. providing space for utility services;
- iv. reflecting neighbourhood identity and amenity;
- v. recognising cross-boundary connections with adjoining districts, and
- vi. providing for the efficient and effective functioning of the strategic transport network, including for freight.
- **b.** Recognise the Central City in the road classification system by establishing a people-focused and slow vehicle inner zone which provides safe and effective access and movement for all forms of transport.

Note:

1. Refer to Appendix 7.12 for a description of the road classification system.

Policy 7.2.1.1 also achieves Objective 7.2.2.

7.2.1.2 **Policy – High trip generating activities**

- a. Manage the adverse effects of high trip generating activities, except for permitted activities within the Central City, on the transport system by assessing their location and design with regard to the extent that they:
 - i. are permitted¹ by the zone in which they are located;
 - ii. are located in urban areas and generate additional vehicle trips beyond what is already established or consented;
 - iii. are accessible by a range of transport modes and encourage public and active transport use;
 - iv. do not compromise the safe, efficient and effective use of the transport system;
 - v. provide patterns of development that optimise use of the existing transport system;
 - vi. maximise positive transport effects;
 - vii. avoid significant adverse transport effects of activities where they are not permitted by the zone in which they are located; and
 - viii. mitigate other adverse transport effects, such as effects on communities, and the amenity of the surrounding environment, including through travel demand management measures;

Independent Hearings Panel

- ix. provide for the transport needs of people whose mobility is restricted; and
- x. integrate and coordinate with the transport system, including proposed transport infrastructure and service improvements.

¹ Refers to the activity being listed as a permitted activity in the activity status table for the zone in which it is located.

Policy 7.2.1.2 also achieves Objective 7.2.2.

7.2.1.3 Policy – Vehicle access and manoeuvring

a. Provide vehicle access and manoeuvring, including for emergency service vehicles, compatible with the road classification, which ensures safety, and the efficiency of the transport system.

Policy 7.2.1.3 also achieves Objective 7.2.2.

7.2.1.4 **Policy – Requirements for car parking and loading**

Outside the Central City

- a. Require car parking and loading spaces which provide for the expected needs of an activity in a way that manages adverse effects.
- b. Enable a reduction in the number of car parking spaces required in circumstances where it can be demonstrated that:
 - i. the function of the surrounding transport network and amenity of the surrounding environment will not be adversely affected; and/or
 - ii. there is good accessibility by active and public transport and the activity is designed to encourage public and active transport use; and /or
 - iii. the extent of the reduction is appropriate to the characteristics of the activity and its location; and/or
 - iv. the extent of the reduction will maintain onsite parking to meet anticipated demand.

Within the Central City:

- c. Enable activities to provide car parking and loading, whilst minimising any adverse effects on the efficiency and safety of the transportation networks, including public transport, to the extent practicable.
- d. Manage the development of commercial car parking buildings and sites within the Central City so that they:
 - i. support the recovery of the Central City;
 - ii. are easily accessible for businesses within the Central City;
 - iii. minimise any adverse effects on the efficiency and safety of the transportation networks of all users, to the extent practicable;
 - iv. protect the amenity of the Central City;
 - v. reduce the need for activities to provide their own on-site parking;
 - vi. do not significantly adversely affect the demand for public transport to, from or within the Central City.

Independent Hearings Panel

Christchurch Replacement District Plan

e. Allow for temporarily vacant sites to be used for car parking within the Central City until 30 April 2018.

Policy 7.2.1.4 also achieves Objective 7.2.2.

7.2.1.5 Policy – Design of car parking and loading areas

- a. Require that car parking and loading areas are designed to:
 - i. operate safely and efficiently for all transport modes and users;
 - ii. function and be formed in a way that is compatible with the character and amenity of the surrounding environment; and
 - iii. be accessible for people whose mobility is restricted.

Policy 7.2.1.5 also achieves Objective 7.2.2.

7.2.1.6 **Policy – Promote public transport and active transport**

- a. Promote public and active transport, by:
 - i. ensuring new, and upgrades to existing, road corridors provide sufficient space and facilities to promote safe walking, cycling and public transport, in accordance with the road classification where they contribute to the delivery of an integrated transport system;
 - ii. ensuring activities provide an adequate amount of safe, secure, and convenient cycle parking and, outside the Central City, associated end of trip facilities;
 - iii. encouraging the use of travel demand management options that help facilitate the use of public transport, cycling, walking and options to minimise the need to travel; and
 - iv. requiring new district centres to provide opportunities for a public transport interchange.
 - v. encouraging the formation of new Central City lanes and upgrading of existing lanes in the Central City, where appropriate, to provide for walking and cycling linkages and public spaces.
 - vi. developing a core pedestrian area within the Central City which is compact, convenient and safe, with a wider comprehensive network of pedestrians and cycle linkages that are appropriately sized, direct, legible, prioritized, safe, have high amenity, ensure access for the mobility impaired and are free from encroachment.

Independent Hearings Panel

Christchurch Replacement District Plan

Policy 7.2.1.6 also achieves Objective 7.2.2.

7.2.1.7 **Policy – Rail level crossings**

- a. Improve or maintain safety at road/rail level crossings by:
 - i. requiring safe visibility at uncontrolled level crossings;
 - ii. managing vehicle accesses close to level crossings; and
 - iii. managing the creation of new level crossings.

Policy 7.2.1.7 also achieves Objective 7.2.2.

7.2.1.8 **Policy – Effects from transport infrastructure**

- a. Avoid or mitigate adverse effects and promote positive effects from new transport infrastructure and changes to existing transport infrastructure on the environment, including:
 - i. air and water quality;
 - ii. connectivity of communities
 - iii. noise, vibration and glare;
 - iv. amenity and effects on the built environment;
 - v. well-being and safety of users

Policy 7.2.1.8 also achieves Objective 7.2.2.

7.2.2 Objective – Adverse effects from the transport system

a. Enable Christchurch's transport system to provide for the transportation needs of people and freight whilst managing adverse effects from the transport system.

7.2.2.1 Policy – Effects from the strategic transport network

a. To manage any adverse effects from the ongoing use, repair, and development of the strategic transport network, whilst recognising the national and regional scale and economic importance of this network, and the role of the strategic transport network in the recovery of Christchurch.

7.2.2.2 Policy – Activities within the Transport Zone

- a. Enable activities for transport purposes and ancillary activities within the Transport Zone that seek to provide, maintain or improve:
 - i. the safety, amenity, efficiency and functionality of the Transport Zone, in particular the strategic transport network; and
 - ii. structures, facilities, services and installations of the transport network.
- b. Enable non-transport related activities which contribute to public amenity and/or provide a public place for community activities, including opportunities for people to interact and spend time whilst not having an adverse effect on:
 - i. the safety, amenity, efficiency and functionality of the transport function of the Zone; and
 - ii. the potential for the full width of the Transport Zone to be utilised for transport use in the future.

Independent Hearings Panel

Christchurch Replacement District Plan

c. Outside the Central City, where land in the Transport Zone is not immediately required for transport purposes, enable non-transport related activities that:

- i. will not give rise to reverse sensitivity effects that would undermine transport activities in the zone;
- ii. do not prevent land designated for transport purposes reverting to a transport use when required;
- iii. do not undermine the future transport use of the land designated for transport purposes; and
- iv. are consistent with the activities provided for in the adjoining zones.
- d. Ensure the development of the Central City South Frame Pedestrian Precinct as shown on the Planning Maps provides, in particular, for safe and convenient pedestrian and cycle access through the South Frame.

7.2.2.3 Policy – Effect on adjacent land uses to the Transport Zone

- a. Manage the adverse effect(s) of an activity within the Transport Zone so that the effects of the activity are consistent with the amenity values and activity of adjacent land uses, whilst providing for the transport network, in particular the strategic transport network to function efficiently and safely.
- b. To ensure adjacent land uses are designed, located and maintained in such a way as to avoid reverse sensitivity effects on the strategic transport network.

Note:

- 1. Policies 7.2.1.1 7.2.1.8 also apply to Objective 7.2.2
- 2. Policies 7.2.2.2 7.2.2.3 also apply to Objective 7.2.1
- 3. For more details on the Council's vision, expectation and plans for transport, during the recovery period and longer term, please refer to the 'Christchurch Transport Strategic Plan'.

Independent Hearings Panel

7.3 How to interpret and apply the rules

- a. The transport rules that apply to activities in all zones are contained in:
 - i. The activity status tables (including activity specific standards) in Rule 7.4.1 Transport; and
 - ii. Rule 7.4.2 Standards Transport.
- b. Activities, outside the Transport Zone, covered by the rules in this chapter are also subject to the rules in the relevant zone chapters.
- c. The activity status table and standards in the following chapters also apply:
 - 5 Natural Hazards;
 - **6** General Rules and Procedures;
 - 8 Subdivision, Development and Earthworks;
 - 9 Natural and Cultural Heritage;
 - 11 Utilities and Energy; and
 - 12 Hazardous Substances and Contaminated Land
- d. Where the word 'facility' is used in the rules (e.g. spiritual facility), it shall also include the use of the site/building for the activity that the facility provides for, unless expressly stated otherwise.

Similarly, where the word/phrase defined includes the word 'activity' or 'activities', the definition includes the land and/or buildings for that activity unless expressly stated otherwise in the activity status table.

- e. Within the Central City, any land vested in the Council or the Crown as road pursuant to any enactment of provision in this plan, from the date of vesting shall be subject to the rules in the Transport Zone.
- f. Within the Central City, if a road within the Transport zone has been lawfully stopped under any enactment, and any relevant designation removed, then the land shall no longer be subject to the rules in the Transport Zone but will instead be subject to the rules of the adjoining zoned land (as shown on the Planning Maps) from the date of the stopping and removal of any relevant designation.
- g. Within the Central City, where the zoning of the adjoining land on one side the road being stopped is different to that of that other side then the zone boundary shall be deemed as the centre line of the road.

Independent Hearings Panel

7.4 Rules - Transport

7.4.1 Activity status tables - Transport

7.4.1.1 **Permitted activities**

- a. The activities listed below are permitted activities if they meet any activity specific standards set out in this table and the standards in Rule 7.4.2.
- b. Activities may also be controlled, restricted discretionary, discretionary or non-complying as specified in Rules 7.4.1.2 7.4.1.5 below.

	Activity	Activity specific standards
P1	Any activity that meets Rule 7.4.2.1 Minimum number and dimensions of car parks required.	Nil
P2	Any activity that meets Rule 7.4.2.2 Minimum number of cycle parking facilities required.	
P3	Any activity that meets Rule 7.4.2.3 Minimum number of loading spaces required.	
P4	Any activity that meets Rule 7.4.2.4 Manoeuvring for parking and loading areas.	
Р5	Any activity that meets Rule 7.4.2.5 Gradient of parking and loading areas.	
P6	Any activity that meets Rule 7.4.2.6 Design of parking and loading areas.	
P7	Any activity that meets Rule 7.4.2.7 Access design.	
P8	Any activity that meets Rule 7.4.2.8 Vehicle crossings.	
P9	Any activity that meets Rule 7.4.2.9 Location of buildings and access in relation to road/rail level crossings.	
P10	Any activity that does not require resource consent in accordance with Rule 7.4.2.10 - High trip generators.	
P11	Only until 30 April 2018, in the Rural Quarry Zone, heavy vehicle trips for any quarrying activity that do not exceed the average daily heavy vehicle trip generation that existed for the 12 month period prior to 27 August 2014.	
	Note: P11 is a temporary measure to allow existing activities in the Rural Quarry Zone to continue while they seek the necessary	

Independent Hearings Panel

	Activity	Activity specific standar	ds	
P12	 consents required by this chapter. The average daily heavy trip generation relates to, and shall be calculated for, each calendar month. The operation or maintenance of transport infrastructure (including ancillary office activities and car parking) and freight handling activities in the Transport Zone. 			
P13		 a. The maximum height (excluding street light safety cameras and feed) Distance of the closest point of the building from the boundary of a Residential, Commercial (excluding Commercial Retail Park), Specific Purpose Hospital Zone or Open Space Community Park Zone: Less than 15 metres 15-50 metres More than 50 metres b. The maximum gross at the locations marked 	ting, poles, tra nces) shall be Maximum height - within a road reserve: 5 metres* 5 metres* 10 metres floor area of b	Maximum height - not within a road reserve:#: 8 metres 10 metres 15 metres wuildings in
		 c. Any building not with located on a site which residential zone, shall 1.8 metres from that he project beyond a build by the recession plane adjacent residential zero. d. The height limit of but Frame. Pedestrian Proplement Planning Maps shall he planning Maps shall he planning for signs a can be found in Chap 2. Road design standards for new roads are condesign standards (inclusting roads are configuration). 	hin road reserve h has a bound have minimu- boundary; and ding envelope es which apply one. hildings in the ecinct shown of be 3 metres. and temporary oter 6. ds (including road we ntrolled by the	ve # that is lary with a um setback of l shall not e constructed y in the South on the y activities road widths) apter 8. Road yidths) for

	Activity	Activity specific standards	
P14	Public transport facilities (including any office or retail activity ancillary to a public transport facility), public amenities and landscaping in the Transport Zone.	 a. Buildings located in road reserve where the closest point of the facility is within 50m of the boundary of a Residential, Commercial (excluding Commercial Retail Park), Specific Purpose Hospital Zone or Open Space Community Park Zone shall be less than 5m in height. b. Buildings (excluding lighting, poles, traffic 	
		signals, safety cameras and fences) shall be less than 3m in height in the South Frame Pedestrian Precinct shown on the Planning Maps.	
		c. Buildings in any other location shall be less than 10 metres in height.	
		 d. The maximum area of buildings in the South Frame Pedestrian Precinct shown on the Planning Maps is 5m². 	
P15	All public artwork, street furniture, community markets, cultural activities or community fund-raising events within road reserve in the Transport Zone or South Frame Pedestrian Precinct shown on the Planning Maps.	Nil. Note – The Council or New Zealand Transport Agency as owner of roads and KiwiRail as the owner of rail corridors may require permits/approval for such activities under other legislation.	
P16	Any verandas, balconies or floor area of a building overhanging road reserve within the Transport Zone.	Nil. Note: The Council or New Zealand Transport Agency as owner of roads and KiwiRail as the owner of rail corridors will have their own separate approval process for granting rights to build overhanging their land. The Council has a policy that is relevant to this process.	
P17	Outside the Central City, any activity in the Transport Zone (except for sensitive activities) permitted in the adjoining zone.	a. The height limits, maximum gross floor area of a building, setbacks and recession planes in Rule 7.4.1.1 P13 apply	
	Note: For the purpose of this rule, where the Transport Zone adjoins two different zones, the provisions of the adjoining zone only apply up to the centre of the Transport Zone in that location.	 b. The applicable activity specific standards and built form standards (except for any minimum building setback from the railway corridor) for the activity in the adjoining zone also apply 	
	For the avoidance of doubt, any activity permitted in the Industrial General Zone, shall be a permitted activity on 99 Ensors Road (Sec 1 SO 448367).	c. On sites adjacent to the rail corridor the minimum building setback from the railway corridor shall be 1.5 metres from the site boundary adjacent to the railway corridor.	
P18	Construction and/or reconstruction of Selkirk Place, Hawkins Road, Hills Road and Prestons Road within the New Neighbourhood Zone (Highfield).	k a. Works shall be in general accordance with the cross-sections shown in Appendix 8.6.26 Diagram A in Chapter 8.	
P19	In Central City - Any activity that complies with 7.4.2.11 - Vehicle access to sites fronting more than one street.	Nil	
P20	In Central City - Any activity that complies with 7.4.2.12 – Central City lane formation.	Nil	

	Activity	Activity specific standards
P21	Any construction or reconstruction of a roadway within the Central City.	 a. Footpaths on both sides of the road shall be provided, unless the legal width of the road is less than 10 metres or the road is designed as a shared space street or is a Central City lane. Note -Road design standards (including road and footpath widths) for new and existing roads are controlled by the Christchurch City Council's Infrastructure Design Standards.

7.4.1.2 Controlled activities – Outside the Central City

- a. The activities listed below are controlled activities.
- b. Discretion to impose conditions is restricted to the matters of control set out in the following table, and as set out for those matters in Rule 7.4.3.

	Activity	The matters over which Council reserves its control
C1	 Outside the Central City, any activity that requires resource consent in accordance with Rule 7.4.2.10 - High trip generators, and where: a. the land use activity is otherwise permitted in the zone where it is located; and b. the activity does not exceed the thresholds in Table 7.1; and c. direct vehicle access is not obtained from a state highway, major arterial road, or crosses a railway line; and d. for a quarrying activity and/or an ancillary aggregates-processing activity in the Rural Quarry Zone, where a vehicle access to the activity is located further than 250 metres from a residential unit. Refer to the Rule 7.4.2.10 for provisions regarding notification. 	Rule 7.4.3.19 - High trip generators.
C2	Outside the Central City, any activity in the Transport Zone (except for sensitive activities) that is a controlled activity in the adjoining zone. For the purpose of this rule, where the Transport Zone adjoins two different zones, the provisions of the adjoining zone only apply up to the centre of the Transport Zone in that location.	 a. The applicable matters of control for the adjoining zone; and b. Rule 7.4.3.20 - Transport infrastructure in the Transport Zone.

7.4.1.3 Restricted discretionary activities

a. The activities listed below are restricted discretionary activities.

Independent Hearings Panel

b. Discretion to grant or decline consent and impose conditions is restricted to the matters of discretion set out in the following table, and as set out for those matters in 7.4.3.

	Activity	The Council's discretion shall be restricted to the following matters:
RD1	Any activity that does not meet any one or more of the standards in Rule 7.4.2; or any activity that requires resource consent in accordance with Rule 7.4.2.10 - High trip generators except where otherwise provided for by Rule 7.4.1.2 C1.	As relevant to the standard that is not met, and as specified for each standard in Rule 7.4.2: Rules 7.4.3.1 - 7.4.3.19 and 7.4.3.22 - 7.4.3.23.
	Refer to the relevant standard for provisions regarding notification.	
RD2	Activities P13, P14 and P18 listed in Rule 7.4.1.1, that do not meet any one or more of the activity specific standards.	a. Rule 7.4.3.20 - Transport infrastructure in the Transport Zone.
RD3	Any formation of an unformed legal road.	a. Rule 7.4.3.21 - Formation of unformed legal roads.
RD4	Outside the Central City, any activity (except for sensitive activities) in the Transport Zone that is a restricted discretionary activity in the adjoining zone.	a. The applicable matters of discretion for the adjoining zone; and
	For the purpose of this rule, where the Transport Zone adjoins two different zones, the provisions of the adjoining zone only apply up to the centre of the Transport Zone in that location.	a. Rule 7.4.3.20 - Transport infrastructure in the Transport Zone –.
	For the avoidance of doubt, any restricted discretionary activity in the Industrial General Zone, shall be a restricted discretionary activity on 99 Ensors Road (Sec 1 SO 448367).	
RD5	Activity P17 listed in Rule 7.2.2.1, that does not meet any one or more of the activity specific standards.	a. The applicable matters of discretion for the adjoining zone; and
		 b. Transport infrastructure in the Transport Zone – Rule 7.4.3.20.
RD6	In the Central City, any site temporarily used for car parking where car parking is the primary activity on that site until 30 April 2018.	a. Temporary car parks during the earthquake recovery period – 7.4.3.25
RD7	In the Central City, any permitted activity that does not comply with the activity specific standard in 7.4.1.1 for P21.	a. Central City Road Cross sections – 7.4.3.24
RD8	In Central City, any permanent car parking buildings or sites where car parking is the primary activity on that site.	 a. Commercial car parking buildings and sites – 7.4.3.26

Independent Hearings Panel Christchurch Replacement District Plan

7.4.1.4 Discretionary activities

The activities listed below are discretionary activities.

	Activity
D1	Any activity in the Transport Zone not provided for as a permitted, controlled, restricted discretionary or non-complying activity.

7.4.1.5 Non complying activities

The activities listed below are non-complying activities.

Activity
NC1 Except where provided for in P12 – P16 and P18 listed in Rule 7.

NC1	Except where provided for in P12 – P16 and P18 listed in Rule 7.4.1.1, or in RD2 or RD3 listed in Rule 7.4.1.3, any activity in the Transport Zone that is a non-complying activity in the adjoining zone.	
	For the purpose of this rule, where the Transport Zone adjoins two different zones, the provisions of the adjoining zone only apply up to the centre of the Transport Zone in that location.	
NC2	C2 Any building or structure (except transport infrastructure and utilities that comply with the New Zealand Electrical Code of Practice for Electrical Safe Distances (NZECP 34:2001) that exceeds 2.5 metres in height within:	
	- 12 metres of the centre line of a 110kV or a 220kV National Grid transmission line, or/and	
	- 10 metres of the centre line of a 66kV National Grid transmission line.	
NC3	Any activity within the Central City Business Zone (Core) that does not comply with 7.4.2.1 d.	

Notes:

- 1. The National Grid transmission lines are shown on the planning maps.
- 2. Vegetation to be planted around the National Grid should be selected and/or managed to ensure that it will not breach the Electricity (Hazards from Trees) Regulations 2003.
- 3. The New Zealand Electrical Code of Practice for Electrical Safe Distances (NZECP 34:2001) contains restrictions on the location of structures and activities in relation to National Grid transmission lines. Buildings and activities in the vicinity of National Grid transmission lines must comply with the NZECP 34:2001.

7.4.2 Standards — Transport

7.4.2.1 Minimum number and dimensions of car parks required

Outside of the Central City

	Applicable to:	Standard	The Council's discretion shall be limited to the following matters:
a.	Any activity:	At least the minimum number of car parking spaces in Table 7.2 in Appendix 7.1 shall be provided on the same site as the activity. The minimum number of car parking space required may be reduced by the relevant amount if the activity qualifies for any of the permitted reductions in Appendix 7.14.	Rule 7.4.3.1 - Minimum number of carparks required.
b.	Any car parks available to the general public.	Car parking spaces shall be provided with the minimum dimensions in Table 7.4 in Appendix 7.1.	Rule 7.4.3.2 - Parking space dimensions.
с.	 Any activity: i. where standard car parks are provided (except residential developments with less than 3 units); or ii. containing buildings with a GFA of more than 2,500m². 	At least the minimum number of mobility car parking spaces in accordance with Table 7.3 in Appendix 7.1 shall be provided on the same site as the activity.	Rule 7.4.3.3 - Mobility parking spaces.

Within the Central City

	Applicable to	Standard	The Council's discretion shall be limited to the following matters:
d.	Any activity (except within the Central City Residential Zone)	No onsite car parking is required within the Central City, however, if car parking is provided any car parking and associated manoeuvre area shall be no greater that 50% of the GLFA of the buildings on the site.	Matters specified in 7.4.3.27 – Car parking areas
e.	Any car park spaces provided, except residential activities.	Any car parking spaces provided shall have the minimum dimensions in Appendix 7.1, Table 7.4.	Matters specified in 7.4.3.2 – Parking space dimensions

Independent Hearings Panel Christchurch Replacement District Plan

f.	Any activity (other than in respect of residential activities): i. where car parks are provided, or ii. containing buildings with GFA of more than 2,500m ² .	The minimum number of mobility parking spaces in accordance with Appendix 7.1 shall be provided on the same site as the activity.	Matters specified in 7.4.3.3 – Mobility parking spaces
----	--	--	--

NOTE: For the avoidance of doubt there is no requirement to provide mobility parking spaces for residential activities within the Central City.

7.4.2.2 Minimum number of cycle parking facilities required

	Applicable to:	Standard	The Council's discretion shall be limited to the following matters:
a.	Any activity.	At least the minimum amount of cycle parking facilities in accordance with Appendix 7.2 shall be provided on the same site as the activity.	Rule 7.4.3.4 - Minimum number of cycle parking facilities.

7.4.2.3 Minimum number of loading spaces required

	Applicable to:	Standard	The Council's discretion shall be limited to the following matters:
a.	Any activity where standard car parks are provided.	At least the minimum amount of loading spaces in accordance with Appendix 7.3 shall be provided on the same site as the activity.	Rule 7.4.3.5 - Minimum number of loading spaces required

7.4.2.4 Manoeuvring for parking and loading areas

	Applicable to:	Standard	The Council's discretion shall be limited to the following matters:
a.	Any activity with a vehicle access.	On-site manoeuvring area shall be provided in accordance with Appendix 7.6.	Rule 7.4.3.6 - Manoeuvring for parking and loading spaces
b.	 Any activity with a vehicle access to: a major or minor arterial road; or a collector road where 	On-site manoeuvring area shall be provided to ensure that a vehicle can manoeuvre in a forward gear on to and off a site.	Rule 7.4.3.6 - Manoeuvring for parking and loading spaces

Independent Hearings Panel

Christchurch Replacement Di

<u> </u>		.1
		three or more car
		parking spaces are
		provided on site; or
	iii.	six or more car
		parking spaces; or
		purking spuces, or
	iv.	a heavy vehicle bay
		required by Rule
		7.4.2.3; or
		- 11
	v.	a local street or local
		distributor street
		within the Central
		City core; or
	vi.	a main distributor
		street within the
		Central City where the
		vehicle access serves
		three or more parking
		spaces; or
		spaces, or
	vii.	a local street outside
		the Central City core
		and the vehicle access
		serves six or more
		parking spaces.

Any application arising from this rule shall not be limited or publicly notified.

7.4.2.5 Gradient of parking and loading areas

Applicable to:		Standard	The Council's discretion shall be limited to the following matters:
All non- residential activities with vehicle	a. Gradient of surfaces at 90 degrees to the angle of parking (i.e. parking stall width).	Gradient shall be $\leq 1:16$ (6.26%).	Rule 7.4.3.7 - Gradient of parking and loading spaces
access.	b. Gradient of surfaces parallel to the angle of parking (i.e. parking stall length).	Gradient shall be $\leq 1:20$ (5%).	
	c. Gradient of mobility car park spaces.	Gradient shall be $\leq 1:50$ (2%).	

Any application arising from this rule shall not be limited or publicly notified.

7.4.2.6 Design of parking and loading areas

	Applicable to:	Standard	The Council's discretion shall be limited to the following matters:
--	----------------	----------	---

a.	All non-residential activities with parking and/or loading areas used during hours of darkness.	Lighting of parking and loading areas shall be maintained at a minimum level of two lux, with high uniformity, during the hours of operation.	Rule 7.4.3.8 - Illumination of parking and loading spaces
b.	 Any urban activity, except: i. residential activities containing less than three car parking spaces; or 	The surface of all car parking, loading, and associated access areas shall be formed, sealed and drained and car parking spaces permanently marked.	Rule 7.4.3.9 - Surface of parking and loading areas
	ii. sites where access is obtained from an unsealed road; oriii. temporary activities.		

Any application arising from this rule shall not be limited or publicly notified.

7.4.2.7 Access design

	Applicable to:	Standard	The Council's discretion shall be limited to the following matters:
a.	Any activity with vehicle access.	Access shall be provided in accordance with Appendix 7.7.	Rule 7.4.3.10 - Vehicle access design
b.	Any activity providing 4 or more car parking spaces or residential units.	Queuing Spaces shall be provided in accordance with Appendix 7.8.	Rule 7.4.3.11 - Queuing spaces
с.	 Any vehicle access: i. to an urban road serving more than 15 car parking spaces or more than 10 heavy vehicle movements per day; and/or ii. on a key pedestrian frontage. 	Either an audio and visual method of warning pedestrians of the presence of vehicles or a visibility splay in accordance with Appendix 7.9 shall be provided. If any part of the access lies within 20 metres of a Residential Zone any audio method should not operate between 8pm and 8am.	Rule 7.4.3.12 - Visibility splay
d.	Within the Central City, any vehicle access to a road serving more than 15 car parking spaces or more than 10 heavy vehicle movements per day, where the site provides access onto any street within the core.	An audio and visual method of warning pedestrians of the presence of vehicles about to exit the access point shall be provided.	Matters specified in 7.4.3.12 – Visibility splays
e.	Within the Central City, any vehicle access to a road serving more than 15 car parking spaces or more than 10 heavy vehicle movements per day, in any other location not covered by clause d above.	Either an audio and visual method of warning pedestrians of the presence of vehicles about to exit the access point or a visibility splay in accordance with Appendix 7. 9 – Visibility splay, shall be provided. If any part of the access lies within 20 metres of a Residential Central City Zone any	Matters specified in 7.4.3.12 - Visibility splays

Independent Hearings Panel Christchurch Replacement District Plan

audio method sho between 8pm and when associated emergency service	d 8am, except with an
---	--------------------------

Any application arising from this rule shall not be limited or publicly notified.

7.4.2.8 Vehicle crossings

	Applicable to:	Standard	The Council's discretion shall be limited to the following matters:
a.	Any activity with a vehicle access to any road or service lane.	A vehicle crossing shall be provided constructed from the property boundary to the edge of the carriageway / service lane.	Rule 7.4.3.13 - Vehicle crossing design
b.	Any vehicle crossing on an arterial road or collector road. with a speed limit 70 kilometres per hour or greater.	Vehicle crossing shall be provided in accordance with Appendix 7.10.	Rule 7.4.3.13 - Vehicle crossing design
c.	Any vehicle crossing to a rural selling place.	Vehicle crossing shall be provided in accordance with Figure 7.13 in Appendix 7.10.	Rule 7.4.3.13 - Vehicle crossing design
d.	Any vehicle crossing on a road with a speed limit 70 kilometres per hour or greater.	The minimum spacing to an adjacent vehicle crossing on the same side of the frontage road, shall be in accordance with Table 7.14 in Appendix 7.11.	Rule 7.4.3.14 - Minimum distance between vehicle crossings
e.	Any activity with a vehicle crossing.	The maximum number of vehicle crossings shall be in accordance with Table 7.15a (outside the Central City) and Table 7.15b (within the Central City) in Appendix 7.11.	Rule 7.4.3.15 - Maximum number of vehicle crossings
f.	Any activity with a vehicle crossing.	The minimum distance between a vehicle crossing and an intersection shall be in accordance with the Table 7.16a (outside the Central City) and Table 7.16b (within the Central City) in Appendix 7.11.	Rule 7.4.3.16 - Minimum distance between vehicle crossings and intersections
g.	Any vehicle crossing on a rural road.	The minimum sight lines to vehicle crossings shall be provided in accordance with Figure 7.15 in Appendix 7.11.	Rule 7.4.3.17 - Sight lines at vehicle crossings

Any application arising from this rule shall not be publicly notified and be limited notified only to the New Zealand Transport Agency (NZTA) and only where there is direct access to a state highway and the NZTA has not given its written approval.

Note:

All vehicle crossings designed and constructed onto public roads managed by Council require a vehicle crossing application and the form can be found at:

resources.ccc.govt.nz/files/VehicleCrossingApplication-docs.pdf. An approval must be given before

construction can start. Design and construction works shall be at the Owner or Developer's own expense. Standards for the design of vehicle crossings can be found in Council's Construction Standard Specifications.

7.4.2.9	Location of buildings and access in relation to road/rail level crossings	

	Applicable to:	Standard	The Council's discretion shall be limited to the following matters:
a.	Any new road or access that crosses a railway line.	No new road or access shall cross a railway line.	Rule 7.4.3.18 - Location of buildings and access in relation to rail/road level crossings
b.	All new road intersections located less than 30 metres from a rail level crossing limit line.	The road intersection shall be designed to give priority to rail movements at the level crossing through road traffic signals.	Rule 7.4.3.18 - Location of buildings and access in relation to rail/road level crossings
с.	All new vehicle crossings located less than 30 metres from a rail level crossing limit line.	No new vehicle crossing shall be located less than 30 metres from a rail level crossing limit line unless the boundaries of a site do not enable the vehicle crossing to be more than 30 metres from a rail level crossing limit line.	Rule 7.4.3.18 - Location of buildings and access in relation to rail/road level crossings
d.	Any building located close to a level crossing not controlled by automated warning devices (such as alarms and/or barrier arms).	Buildings shall be located outside of the sight triangles in Appendix 7.13.	Rule 7.4.3.18 - Location of buildings and access in relation to rail/road level crossings

Any application arising from this rule shall not be publicly notified and be limited notified only to KiwiRail and where KiwiRail has not given its written approval.

7.4.2.10 High trip generators

- i. This rule applies to activities located outside the Central City, and activities within the Central City that are not exempt from this rule under ii. below, that exceed the following thresholds.
- ii. Within the Central City Permitted activities² are exempt from this rule.

² Permitted Activities are those listed in the permitted activity tables in the zone chapters and are generally anticipated in the zones. For the purpose of this rule permitted activities must comply with the built form standards for the maximum building height for activity in the zone, any site coverage standards for the activity in the zone, and all the activity specific standards for the activity in the zone. Non-compliance with any other built form standards or being subject to an urban design assessment does not trigger the need to be subject to this rule.

	Applicable to:	Resource consent under Rule 7.4.1.2 C1 or Rule 7.4.1.3 RD1 is required for activities with:	The matters over which Council reserves its control or restricts its discretion shall be limited to the following matters:
a.	Education Activities (Schools).	More than 150 students	Rule 7.4.3.19 - High trip
b.	Education Activities (Pre-School).	More than 50 children	generators
c.	Education Activities (Tertiary Education and Research Activities).	More than 250 FTE students	
d.	Health Care Facilities.	More than 500 m ² GFA	
e.	Industrial Activities (excluding Warehousing and Distribution Activities).	More than 5,000 m ² GFA	
f.	Industrial Activities (Warehousing and Distribution Activities).	More than 10,000 m ² GFA	
g.	Offices.	More than 1750 m ² GFA	
h.	Residential Activities.	More than 60 residential units	
i.	Retail Activities (excluding factory shops, retail park zones, trade suppliers and food and beverage outlets).	More than 500 m ² GLFA	
j.	Retail Activities (factory shops, retail park zones, but excluding trade suppliers and food and beverage outlets).	More than 1000 m ² GLFA	
k.	Mixed use and other activities (not listed above), except where Rule 7.2.2.1 P11 applies.	More than 50 vehicle trips per peak hour or 250 heavy vehicle trips per day (whichever is met first) 'Peak hour' are those hours between 3pm and 7pm on a weekday.	

When resource consent under is required:

- 1. An Integrated Transport Assessment shall be undertaken for activities that are High Trip Generators (i.e. are controlled or restricted discretionary activities under Rule 7.4.1.2 C1 or Rule 7.4.1.3 RD1).
- 2. If an Integrated Transport Assessment has already been approved for the site as part of a granted resource consent, then these rules do not apply to any development that is within the scope of that Integrated Transport Assessment and in accordance with the resource consent, unless the resource consent has lapsed.
- 3. A basic Integrated Transport Assessment shall be undertaken for High Trip Generators that do not exceed the thresholds in Rule 7.4.3.19 Table 7.1. A full Integrated Transport Assessment shall be undertaken for activities that exceed the thresholds in Rule 7.4.3.19 Table 7.1.

- 4. Guidance on preparing an Integrated Transport Assessment to address the assessment matters in Rule 7.3.19 may be obtained from Christchurch City Council's Integrated Transport Assessment Guidelines.
- 5. For the purposes of calculating the thresholds in Rule 7.4.2.10 (and Table 7.1):
 - i. for existing activities with access to urban roads, the level of trip generation and scale of activity that existed prior to the plan becoming operative will not be included;
 - ii. for existing activities with access to rural roads, the level of trip generation and scale of activity that existed prior to the plan becoming operative shall be included;
 - iii. for education activities the thresholds in Rule 7.4.2.10 (and table 7.1) shall only apply to any additional traffic generation from a site which increases the number of children, students or FTE students.

However, i and iii do not apply if the existing activity's vehicle access arrangements change so that more than 50 vehicle trips per peak hour will use a new vehicle access to the activity and / or the volumes using any existing vehicle access to the activity increases by more than 50 vehicle trips per peak hour.

- 6. Other than as required by 7 or 8 below, the application shall not be publicly or limited notified where:
 - a. the land use activity is otherwise permitted in the zone where it is located and direct vehicle access is not from a state highway or crosses a KiwiRail railway line; or
 - b. the land use activity is otherwise permitted in the zone where it is located and direct vehicle access is from a state highway or crosses a KiwiRail railway line and written approval/s have been provided by the NZ Transport Agency and/or KiwiRail (whichever is relevant);
- 7. Where written approvals have not been provided under 6b above, Council shall give limited notification of the application to the New Zealand Transport Agency and/or KiwiRail only.
- 8. For a quarrying activity and/or an ancillary aggregates-processing activity in the Rural Quarry Zone, where a vehicle access to the activity is located within 250 metres of a residential unit, the Council shall give limited notification of the application to the owners/occupiers of that residential unit only, unless such approvals have already been provided.

7.4.2.11 Vehicle access to sites fronting more than one street – Within the Central City

	Applicable to		The Council's discretion shall be limited to the following matters:
a	Any new vehicle access.	Vehicle access shall be provided in accordance with Appendix 7.15.	Matters specified in 7.4.3.22

95

	Applicable to	Standard	The Council's discretion shall be limited to the following matters:
a	Any new Central City lane created.	The legal width of the Central City lane shall be between 6m and 12m and have a minimum height clearance of 4.5m.	Matters specified in 7.4.3.23

7.4.2.12 Lane Formation – Within the Central City

7.4.3 Matters of control and discretion

When considering applications for controlled activities, the Council's power to impose conditions is restricted to the matters over which control is reserved in the table in Rule 7.4.1.2, and as set out for that matter below.

When considering applications for restricted discretionary activities, the Council's discretion to grant or decline consent, or impose conditions, is restricted to the matters over which discretion is restricted in the table in Rule 7.4.1.3, and as set out for that matter below.

7.4.3.1 Minimum number of car parks required

The following are the matters of discretion for Rule 7.4.2.1 a.:

- a. Whether the equivalent number of parking spaces can be provided on a separate site which:
 - i. is sited within safe and easy walking distance of the activity; and
 - ii. does not require people to cross arterial roads to gain access to the activity, thereby compromising the safety of pedestrians and the function of the road, unless there are safe crossing facilities; and/or
 - iii. is clearly associated with the activity through signage or other means; and/or
 - iv. whether a legal agreement has been entered into, bonding the parking to the activity; and/or
 - v. is surrounded by appropriate land use activities with which the car parking is compatible.
- b. Whether the parking demand occurs at a different time from another land use activity, with which a parking area could be shared without adverse effects for on street parking.
- c. Whether a legal agreement has been entered into securing mutual usage of any parking areas shared with other activities.
- d. Where the required number of off-street car parking spaces are not to be provided:
 - i. whether the proposal or application demonstrates that it will generate more or less parking and/or staff parking demand than is required by this District Plan;
 - ii. whether the required parking can physically be accommodated on the site and/or off site;

Independent Hearings Panel

- iii. whether the movement function, safety and amenity values of the road network and surrounding environment may be adversely affected by extra parked and manoeuvring vehicles on these roads;
- iv. whether the site is well serviced by public transport and is designed or operated to facilitate public transport use;
- v. whether additional cycle parking facilities (more than the number required by this District Plan) have been provided to offset a reduction in the number of car parking spaces, and there is a reasonable expectation of them being used;
- vi. the cumulative effect of the lack of onsite parking spaces for the proposal in conjunction with other activities in the vicinity which are not providing the required number of parking spaces;
- vii. whether the reduction in parking will affect the ability of future activities on the site to meet the parking requirements;
- viii. whether the safety of pedestrians will be affected by being set down on-street;
- ix. whether a reduction in, or waiver of, the required onsite car parking will reduce travel to the activity by private vehicles and facilitate public and active transport use, such as through the development and implementation of a travel plan;
- x. whether a reduction in, or waiver of, the required onsite car parking will enable a significant improvement in the urban design, appearance, and amenity values of the site and a more efficient site layout without compromising the amenity values, safety and efficiency of the transport network;
- xi. whether a reduction in, or waiver of, the required onsite car parking is appropriate because there are other public parking facilities close to the activity that can be used by people accessing the activity; and
- xii. whether there are mitigating factors for a reduced parking supply, with regard given to the parking reduction adjustment factors in Appendix 7.14.
- xiii. whether a reduction in or waiver of required on-site car-parking would contribute to the protection of waterway setbacks or natural, heritage or cultural (including Ngāi Tahu/Manawhenua) values.

7.4.3.2 Parking space dimensions

The following are matters of discretion for Rule 7.4.2.1 b.:

- a. The safety and usability of the parking spaces.
- b. Whether a parking stacker or a similar mechanism is being used.

7.4.3.3 Mobility parking spaces

The following are matters of discretion for Rule 7.4.2.1 c.:

a. Whether the equivalent number of mobility car park spaces can be provided on a separate site which:

Independent Hearings Panel

- i. is sited within a readily accessible distance from the activity for persons whose mobility is restricted; and
- ii. is clearly associated with the activity through signage or other means.
- b. Whether the nature of the particular activity is such that it will generate less mobility car parking demand than is required by this District Plan.
- c. Whether the safety of people whose mobility is restricted will be affected by being set down on-street.
- d. Outside the Central City, the assessment matters under Rule 7.4.3.1 also apply.

7.4.3.4 Minimum number of cycle parking facilities required

Outside the Central City, the following are matters of discretion for Rule 7.4.2.2:

- a. Whether adequate alternative, safe and secure cycle parking and end of trip facilities (such as showers and lockers), meet the needs of the intended users, and are available in a nearby location that is readily accessible.
- b. Whether the parking can be provided and maintained in a jointly used cycle parking area.
- c. Whether a legal agreement has been entered into securing mutual usage of any cycle parking areas shared with other activities.
- d. Whether the cycle parking facilities are designed and located to match the needs of the intended users.
- e. Whether the provision, design and location of cycle parking facilities may disrupt pedestrian traffic, disrupt active frontages, or detract from an efficient site layout or street scene amenity values.
- f. Whether the number of cycle parking spaces and end of trip facilities provided are sufficient considering the nature of the activity on the site and the anticipated demand for cycling.

Within the Central City, the following are matters of discretion for Rule 7.4.2.2:

- g. The extent to which alternative adequate cycle parking is available which is within easy walking distance of the development entrance.
- h. Whether the provision for cyclists is sufficient considering the nature of the activity on the site and the anticipated demand for cycling to the site and adjacent activities.
- i. Whether the provision for cyclists is practicable and adequate considering the layout of the site, and the operational requirements of the activity on the site.
- j. Matters of discretion b. and d. also apply within the Central City.

7.4.3.5 Minimum number of loading spaces required

The following are matters of discretion for Rule 7.4.2.3:

a. Whether the nature and operation of the particular activity will require loading spaces of a different size, number and frequency of use.

Independent Hearings Panel

b. Whether an off-street shared loading area can be safely and efficiently provided in conjunction with an adjacent activity.

In addition, outside of the Central City:

- c. Whether a legal agreement has been entered into securing mutual usage of any loading areas shared with other activities.
- d. Whether loading can be safely and efficiently undertaken on-street.
- e. Whether the movement function and/or safety of the surrounding transport network may be adversely affected by extra parked and manoeuvring vehicles on street.
- f. Whether loading and service functions disrupt pedestrian and cycling traffic, disrupt active frontages, or detract from street scene amenity values.
- g. Whether there is an existing on-street loading facility, that can be used safely, within 50m of the site, and the route between the loading facility and the site does not require crossing any road.

7.4.3.6 Manoeuvring for parking and loading areas

The following are matters of discretion for Rule 7.4.2.4:

- a. Whether there would be any adverse effects on the efficiency, safety and amenity values of users of transport modes within and passing the site, and/or function of the frontage road.
- b. The number and type of vehicles using the parking or manoeuvring area.
- c. Whether the required manoeuvring area can physically be accommodated on the site.
- d. Whether the strategic transport network is adversely affected.

7.4.3.7 Gradient of parking and loading areas

The following are matters of discretion for Rule 7.4.2.5:

- a. Whether the gradient noncompliance affects any mobility parking spaces, and whether the proposed gradient will make it difficult for people whose mobility is restricted to use these parking spaces.
- b. The total number of parking spaces affected by the gradient noncompliance.
- c. Whether the gradient will make the use of the parking and loading spaces impracticable.
- d. Whether the drainage facilities are adequately designed and will not cause adverse effects on neighbouring sites.

Independent Hearings Panel

Christchurch Replacement District Plan

7.4.3.8 Illumination of parking and loading areas

The following are matters of discretion for Rule 7.4.2.6 a.:

a. Whether the facility is often used during the hours of darkness.

- b. Whether other light sources in the area give adequate light to provide security for users of the area.
- c. Whether glare from the light source will adversely affect the safety of surrounding roads and/or the rail corridor.

7.4.3.9 Surface of parking and loading areas

The following are matters of discretion for Rule 7.4.2.6 b.:

- a. Whether the noncompliance will cause adverse effects on the activity and on other sites in the area in terms of noise and dust nuisance.
- b. Whether mud or gravel will be carried on to public roads, footpaths or the rail corridor.
- c. Whether the materials used for the car park surface and the car park's stormwater management system will adequately manage contaminants from runoff and flooding.
- d. Outside the Central City, whether permeable surfaces are suitable.

7.4.3.10 Vehicle access design

The following are matters of discretion for Rule 7.4.2.7 a.:

- a. Whether the driveway serves more than one site and the extent to which other users of the driveway may be adversely affected.
- b. Whether there are any adverse effects on the safety and amenity values of neighbouring properties and/or the function of the transport network.
- c. The effects on the safety and security of people using the facility.
- d. Whether the access disrupts, or results in conflicts with, active frontages, convenient and safe pedestrian circulation and cycling flows or will inhibit access for emergency service vehicles where on-site access is required.
- e. Whether the safety of pedestrians, particularly the aged and people whose mobility is restricted, will be compromised by the length of time needed to cross a wider driveway.
- f. Whether the legal width of access is restricted by the boundaries of an existing site and/or an existing building.
- g. Where the access exceeds the maximum gradient standards, in addition to a. to f. above:
 - i. whether the gradient will make the use of the access impracticable, including inhibiting access for emergency service vehicles where on-site access is required.
 - ii. whether the drainage facilities are adequately designed and will not cause adverse effects on neighbouring sites.

Independent Hearings Panel

Christchurch Replacement District Plan

7.4.3.11 Queuing spaces

The following are matters of discretion for Rule 7.4.2.7 b.:

- a. Whether there would be any adverse effects on the safety, amenity values and/or efficient operation and functioning of the frontage road or a rail level crossing.
- b. The effect of queuing vehicles on the safety of pedestrians and cyclists.

7.4.3.12 Visibility splay

The following are matters of discretion for Rule 7.4.2.7 c., d. and e.:

- a. Whether vehicles exiting the vehicle access, and cyclists and pedestrians on the footpath or frontage road, are likely to be aware of each other in time to avoid conflicts.
- b. Whether the speed and volume of vehicles using a vehicle access, and/or the volumes of cyclists and pedestrians on the footpath or frontage road, will exacerbate the adverse effects of the access on people's safety.
- c. Outside the Central City, if a visibility splay is unable to be provided, whether alternative adequate methods of improving pedestrian safety at the vehicle access have been provided, for example an audio and/or visual method of warning pedestrians of the presence of vehicles about to exit the access.

7.4.3.13 Vehicle crossing design

The following are matters of discretion for Rule 7.4.2.8 a., b. and c.:

- a. The number of pedestrian movements and the number and type of vehicles using or crossing the vehicle crossing.
- b. The ability for vehicles to use the vehicle crossing without adversely affecting the safety and/or efficiency of the frontage road or rail level crossing.
- c. The speed at which vehicles will be able to enter/exit the site and the effect of this on the safety of pedestrians and other road users.
- d. Within the Central City, whether the safety of pedestrians, particularly the aged and people whose mobility is restricted will be compromised by the length of time needed to cross a wider driveway.

7.4.3.14 Minimum distance between vehicle crossings

The following are matters of discretion for Rule 7.4.2.8 d.:

- a. Whether the landscaping adjacent to the road will be adversely affected by the location of the vehicle crossing.
- b. Whether safety will be adversely affected by conflict between manoeuvring vehicles at the crossings.

7.4.3.15 Maximum number of vehicle crossings

The following are matters of discretion for Rule 7.4.2.8 e.:

- a. Whether the extra crossing(s) will adversely affect the efficient and safe operation of the road for all road users.
- b. Any cumulative effects of the introduction of extra vehicle crossings when considered in the context of existing and future vehicle crossings serving other activities in the vicinity.
- c. Whether the physical form of the road will minimise the adverse effects of the extra vehicle crossings for example the presence of a solid median to stop right hand turns.
- d. Outside of the Central City, whether the landscaping adjacent to the road will be adversely affected by the vehicle crossings.

7.4.3.16 Minimum distance between vehicle crossings and intersections

The following are matters of discretion for Rule 7.4.2.8 f. - Outside the Central City:

- a. Whether extra conflict may be created by vehicles queuing across the vehicle crossing.
- b. Whether any potential confusion between vehicles turning at the crossing or the intersection may have adverse effects on safety.
- c. The effects on the safety of users of all transport modes.
- d. Whether the number and type of vehicles generated by the activity on the site will adversely affect the frontage road, particularly at times of peak traffic flows on the road.
- e. Whether the speed and volume of vehicles on the road will exacerbate the adverse effects of the vehicle crossing on the safety of users of all transport modes.
- f. Whether the geometry of the frontage road and intersections will mitigate the adverse effects of the vehicle crossing.
- g. Whether there are present, or planned, traffic controls along the road corridor where the vehicle crossing is proposed.
- h. Any cumulative effects when considered in the context of existing and future vehicle crossings serving other activities in the vicinity.
- i. Whether traffic mitigation measures such as medians, no right turn or left turn signs, or traffic calming measures are proposed.

The following are matters of discretion for Rule 7.2.3.8 f. – within the Central City:

- j. the extent to which any extra conflict may be created by confusion between vehicles turning at the crossing or the intersection; and the need for drivers to assimilate information thereby adversely affecting concentration and consequently the safety of the road;
- k. the extent to which the number and type of vehicles generated by the site will adversely affect the frontage road and intersections, particularly at times of peak traffic flows on the road;
- 1. whether the speed and volume of vehicles on the frontage road and intersections will exacerbate the adverse effects of the access on the safety of road users;
- m. whether the geometry of the frontage road and intersections will mitigate the adverse effects of the access.

Independent Hearings Panel

7.4.3.17 Sight lines at vehicle crossings

The following are matters of discretion for Rule 7.4.2.8 g.:

- a. Whether the operating speed environment of the road is such that the sight line standards can be safely reduced.
- b. Whether the sight line distances at the vehicle crossing are adequate to provide safe ingress/egress.

7.4.3.18 Location of building and access in relation to rail/road level crossings

The following are matters of discretion for Rule 7.4.2.9 a., b. and c.:

- a. Where a new road or access crosses a railway line and/or a road intersection or vehicle crossing does not comply with the minimum setback from a rail level crossing limit line:
 - i. whether the safety and efficiency of rail and road operations will be adversely affected;
 - ii. whether a grade separated crossing will be provided; and/or
 - iii. whether connectivity and accessibility for pedestrians, cyclists and vehicles will be improved, without compromising safety.

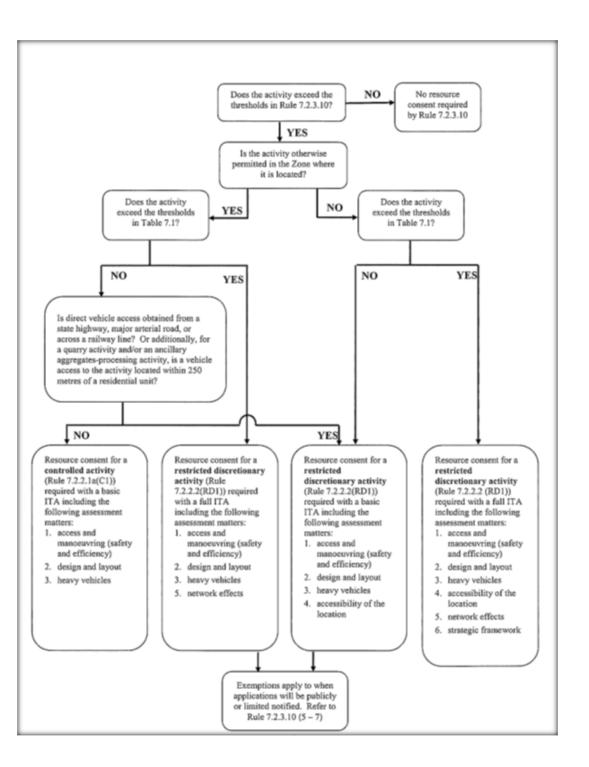
The following are matters of discretion for Rule 7.4.2.9 d.:

- b. Where the minimum setbacks for buildings are not provided:
 - i. whether there will be an adverse effect on the safety of the level crossing for vehicles and pedestrians; and/or
 - ii. whether visibility and safe sight distances will be adversely affected, particularly to the extent that vehicles entering/exiting the level crossing can see trains.

7.4.3.19 High trip generators

The following are matters of control for Rule 7.4.1.2 C1 or matters of discretion for Rule 7.4.1.3 RD1. The following diagram shows the matters of control or discretion that apply to each activity.

[The Council is directed to update the cross-references to Rule and Table numbers in this diagram]



Independent Hearings Panel

	Matters of Control or Discretion	Activities that are otherwise permitted in the Zone's Activity Status Table		Activities that are not permitted in the Zone's Activity Status Table	
		Basic ITA /Controlled activity	Full ITA	Basic ITA	Full ITA
a.	Access and manoeuvring (safety and efficiency)	Yes	Yes	Yes	Yes
b.	Design and Layout	Yes	Yes	Yes	Yes
c.	Heavy vehicles	Yes	Yes	Yes	Yes
d.	Accessibility of the location			Yes	Yes
e.	Network effects		Yes		Yes
f.	Strategic framework				Yes

Note: For clarity, the following table also shows which matters of control or discretion apply to which situations:

- a. Access and manoeuvring (safety and efficiency): Whether the provision of access and on-site manoeuvring associated with the activity, including vehicle loading and servicing deliveries, affects the safety, efficiency, accessibility (including for people whose mobility is restricted) of the site, and the transport network (including considering the road classification of the frontage road).
- b. Design and Layout: Whether the design and layout of the proposed activity maximises opportunities, to the extent practicable, for travel other than by private car, including providing safe and convenient access for travel by such modes.
- c. Heavy vehicles: For activities that will generate more than 250 heavy vehicle trips per day, whether there are any effects from these trips on the roading infrastructure.
- d. Accessibility of the location: Whether the proposed activity has demonstrated the accessibility of the site by a range of transport modes and whether the activity's location will minimise or reduce travel to and from the activity by private vehicles and encourage public and active transport use.
- e. Network effects: Having particular regard to the level of additional traffic generated by the activity and whether the activity is permitted by the zone in which it is located, whether measures are proposed to adequately mitigate the actual or potential effects on the transport network arising from the anticipated trip generation (for all transport modes) from the proposed activity, including consideration of cumulative effects with other activities in the vicinity, proposed infrastructure, and construction work associated with the activity.
- f. Strategic framework: Whether the proposal is consistent with the local and regional transport policy framework.

Independent Hearings Panel

Christchurch Replacement Dist

	Activity	Thresholds		
a.	Education Activities (Schools).	More than 450 students		
b.	Education Activities (PreSchool).	More than 150 children		
c.	Education Activities (Tertiary Education and Research Activities).	More than 750 FTE students		
d.	Health Care Facilities.	More than 1000 m ² GFA		
e.	Industrial Activities (excluding Warehousing and Distribution Activities).	More than 10,000 m ² GFA		
f.	Industrial Activities (Warehousing and Distribution Activities).	More than 20,000 m ² GFA		
g.	Offices.	More than 4000 m ² GFA		
h.	Residential Activities.	More than 120 Residential Units		
i.	Retail Activities (excluding factory shops, retail park zones, trade suppliers and food and beverage outlets).	More than 1000 m ² GLFA and/or		
		in a local or neighbourhood centre identified in Chapter 15, where the total area of development* over any three year period exceeds 1000 m ² GLFA.		
j.	Retail Activities (factory shops and retail park zones, but excluding trade suppliers and food and beverage outlets).	More than 2000 m ² GLFA		
k.	All other activities (not covered by the thresholds above).	More than 120 vehicle trips per peak hour or 1000 vehicle trips per day (whichever is met first).		
		'Peak hour' are those hours between 3pm and 7pm on a weekday.		

 Table 7.1 – Thresholds for full Integrated Transport Assessments

* Development refers to either consented or constructed developments.

7.4.3.20 Transport infrastructure in the Transport Zone

The following are the matters of control for Rule 7.4.1.2 C2 or or matters of discretion for Rule 7.4.1.3 RD2 and RD4:

- a. Whether there is a need for the development in relation to improving the safety, amenity, efficiency or functionality of the Transport Zone.
- b. Any adverse effects on the current or future safety and efficiency of transport modes.
- c. Whether the scale and location of buildings will adversely affect or dominate its surrounding setting including adjacent buildings and the environment. In particular:
 - i. where a larger building is proposed to locate adjacent to areas with smaller buildings, the massing and design of the proposed building should not overly dominate the built scale

Independent Hearings Panel

or open space of the surrounding area. Methods to moderate the bulk of the proposed building may include:

- A. varying roof forms;
- B. window placement;
- C. appropriate use of materials; and
- D. modulation of facades.
- d. Whether the building adversely affects the environment, amenity or activity of adjacent land uses.
- e. Whether there is adequate access to sunlight.
- f. Whether the location or/and the scale of the building does not solely or cumulatively affect public access.
- g. Whether the building results in areas of entrapment or concealment.

In addition, outside of the Central City:

- h. The extent to which the development and activity specific standards of the adjoining zone mitigates potential adverse effects.
- i. If the land is being used for non-transport related activities, the extent to which the activity does not undermine the future use of the land for transport purposes.

7.4.3.21 Formation of unformed legal roads

The following are matters of discretion for Rule 7.4.1.3 RD3:

- a. Whether there is ability to form the unformed legal road in a way that is safe, functional and maintainable at a reasonable cost.
- b. Whether the use of the unformed legal road will adversely affect the environment and/or character of the location and surrounding area (including effects from dust, noise and vibration and effects on visual amenity).
- c. Whether the use of the unformed legal road will adversely affect safe access for other current and potential users of the unformed legal road, including pedestrians and cyclists.

7.4.3.22 Vehicle access to sites fronting more than one street – within the Central City

The following are matters of discretion for Rule 7.4.2.11:

a. Whether there would be any adverse effects on the safety and amenity of all types of road user passing the site, and/or the function of the frontage road, particularly at times of peak traffic flows on the road and the access; and

Independent Hearings Panel

Christchurch Replacement District Plan

b. The extent to which the access disrupts active frontages.

7.4.3.23 Central City lane formation – within the Central City

The following is the matter of discretion for Rule 7.4.2.12:

a. The extent to which the width and height of the lane will adversely affect the amenity of the lane and the safety and efficiency of the lane for all users, including whether the lane provides adequate access for fire appliances.

7.4.3.24 Central City Road Cross sections

The following are matters of discretion for Rule 7.4.1.3 RD4:

- a. The effect on access to adjacent properties;
- b. Any effects on the safety of movement along the road for drivers, pedestrians, cyclists or public transport users;
- c. Any likely adverse effects in terms of the efficiency of traffic movement;
- d. The quality of the streetscape, including the adequacy of provision for street planting and/or grassed berms;
- e. The setback of buildings along the street, and the amenities of properties adjoining the road; and
- f. The amount of on street parking which may be lost or made unavailable and whether this can be accommodated elsewhere.

7.4.3.25 Temporary Car Parks during the Earthquake Recovery period – within the Central City

The following are matters for discretion for Rule 7.4.1.3 RD3:

- a. The extent to which the safety and convenience of people within and passing the site, including vehicles, pedestrians and cyclists, will be affected by the design or location of the car park and access ways;
- b. Whether the design or location of the car park will disrupt active frontages or detract from streetscape amenity in the area;
- c. Whether the car park can be used by other activities to reduce the need for these activities to provide their own parking spaces;
- d. The length of time that the car park is proposed to be operating for; and
- e. The potential activities that may use the additional parking spaces and the degree to which the car park will be utilised.

Any resource consents granted under this Rule will need to set the duration of the consent. The duration of the consent should not exceed a period that is reasonably necessary to support the recovery of the surrounding area. It is intended that the duration of consents under this rule will be no longer than 30 April 2018.

7.4.3.26 Commercial car parking buildings and sites – within the Central City

The following are matters for discretion for Rule 7.4.1.3 RD8:

- a. the potential activities that may use the car park and the degree to which the car park will be utilised;
- b. the need for the car park considering the amount of car parking spaces already provided in the surrounding area;
- c. whether the car parking spaces are needed to meet existing unsatisfied parking demand or are being provided due to anticipated future need;
- d. the integration of the car park area with existing car park areas to operate in a coordinated manner;
- e. the legibility of the car park and the way in which the location of car park is communicated to motorists;
- f. the extent to which the safety and convenience of people within and passing the site, including vehicles, pedestrians and cyclists, will be affected by the design or location of the car park;
- g. whether the design or location of the car park will disrupt active frontages or detract from streetscape amenity in the area;
- h. whether the car park can be used by other activities to reduce the need for these activities to provide their own parking spaces;
- i. the extent to which the car parking facility may adversely affect the demand for public transport to, from or within the Central City.

Note: A parking plan for the Central City has been developed as part of the implementation of the An Accessible City chapter of the Christchurch Central Recovery Plan, which provides more guidance about parking within the Central City.

7.4.3.27 Carparking area – within the Central City

The following are matters of discretion for Rule 7.4.2.1 d.:

- a. the extent to which the safety and amenity of people within and passing the site, including vehicular traffic, pedestrians and cyclists, will be affected by the design or location of parking spaces and access ways;
- b. whether the design or location of the parking spaces will disrupt active frontages or detract from streetscape amenity in the area.

Appendices

Appendix 7.1 – Parking space requirements

- a. The minimum number of car parking spaces provided shall be in accordance with Tables 7.2 and 7.3.
 - i. The car parking requirements listed in Table 7.2 are categorised by activity. When calculating the overall parking requirements for an activity the separation of areas into different activities will be required where the GFA of an activity (or PFA or other such measurement that the standards for the relevant activity is based upon) exceeds 10 per cent of the total GFA of the activity. The total parking requirement for any activity will be the sum of the parking requirements for each area.
 - ii. Where the calculation of the required parks results in a fractional space, any fraction that is less than one-half will be disregarded and any fraction of one-half or more will be counted as one space.
 - iii. Where an activity falls under the definition of more than one activity in Table 7.2, then the higher parking requirement shall apply.
 - iv. Where an activity does not fall within a particular category, the activity which is closest in definition shall apply.
- b. Any space required for off-street parking other than for a residential activity shall be available for staff and visitors during the hours of operation and shall not be diminished by the subsequent erection of any structure, storage of goods, or any other use.
- c. All required staff car parking spaces shall be permanently marked and signed for the exclusive use of staff. Staff parking may be relocated within the site.
- d. Mobility parking spaces shall be provided at the closest possible point to the accessible entrance to the activity with which they are associated, and the most direct route from the mobility car park spaces to the activity shall be accessible for people whose mobility is restricted. The spaces shall be clearly signed.
- e. All car parking spaces and aisle widths shall be laid out in accordance with Table 7.4 and Figure 7.1
- f. Critical manoeuvring areas such as aisles in or between major structures, or changes in grade, shall be designed to accommodate the 99 percentile design vehicle as set out in Appendix 7.5.
- g. All other manoeuvring areas shall be designed to accommodate the 85 percentile design motor car as set out in Appendix 7.4.
- h. Full time equivalent student numbers for Tertiary Education and Research Activities shall be assessed annually as of 1 July, and shall be rounded to the nearest 100 FTE students. Any additional car parks required shall be provided within 12 months of the date of assessment.

Note: Full-time equivalent student means the equivalent number of students based on the number of papers taken to complete a full time course in the normal time, divided by the actual number of students.

Independent Hearings Panel

Christchurch Replacement District Plan

- i. For the purposes of the land held by the University of Canterbury in the Specific Purpose (Tertiary Education) Zone, car parking requirements are to be assessed with regard to the following matters:
 - i. The University of Canterbury Specific Purpose (Tertiary Education) Zone is to be treated as one site;
 - ii. Car parking shall be provided to staff and students of the University as set out in Table 7.2 below;
 - Not less than 20% of the car parks shall be provided West of Waimairi Road and 30% shall be provided East of Ilam Road with the balance provided by University of Canterbury across the site.
- j. For sites with activities, listed under Rule 7.4.2.1(a), that existed on 3 September 2010 (i.e. prior to the Canterbury earthquakes of 2010/2011), Table 7.2 shall be applied to the rebuild of that activity, as follows:
 - i. For the size of the activity's building floor area/ scale of the activity that existed on 3 September 2010, Table 7.2. does not apply, as long as the activity provides at least the same amount of on-site parking that existed on 3 September 2010.
 - ii. For any addition to the size of the activity's building floor area/ scale of the activity that is an increase to what existed on 3 September 2010, Table 7.2 shall apply in respect of the increase.

Note: It is recommended that blue colouring be used to help better identify mobility parking spaces.

 Table 7.2 – Minimum number of car parks required

	A	Car parking spaces	
	Activity	Residents/ Visitors/ Students	Staff
EDU	CATION ACTIVITIES:		
a.	Pre-Schools	1 space/ 10 children	0.5 space per FTE staff
b.	Schools	1 space/ 25 students (year 8 and below) 0.5 spaces/ 25 students (year 9 and above)	0.5 space per FTE staff
c.	Tertiary Education and Research Activities	20 spaces/ 100 FTE students	5.5 spaces/ 100 FTE students
ENT	ERTAINMENT AND RECREATIO	ON FACILITIES:	
d.	Cinemas	2.5 spaces/ 10 seats	1 space/ 1 screen
e.	Theatres	3 spaces/ 10 seats	1 space/ 60 seats
f.	Museums and galleries	1 space/ 30 m ² PFA	1 space/ 300 m ² PFA
g.	Libraries	1 space/ 50 m ² PFA	1 space/ 200 m ² PFA
h.	Gymnasiums (for public, or private club use), dance studios	5 space/ 100 m ² GFA	1 space/ 200 m ² PFA

		Car parking spaces	
	Activity	Residents/ Visitors/ Students	Staff
i.	Sports courts (for public, or private club use)	1 space/ 50 m ² court area	1 space/ 200 m ² court area
j.	Sports fields (for public, or private club use)	15 spaces/ ha pitch area	1 space
k.	Swimming pools (for public, or private club use)	1 space/ 10 m ² pool area	1 spaces/ 200 m ² pool area
1.	Other entertainment/ recreation facilities, if not specified above	specified above 1 space/ 10 m ² PFA, or 1 space/ 10 seats (whichever is greater)	10% of visitor requirements
m.	Fire stations and ambulance stations	1 space/ emergency service vehicle bay	1 space/ emergency service vehicle bay
GUES	ST ACCOMMODATION ACTIVI	TIES:	
n.	Hotels	1 space / 4 bedrooms	1 space/ 30 bedrooms
0.	Other guest accommodation activities, if not specified above	1 space/unit or 1 space/2.5 bedrooms, whichever is the greater (except that for every coach park provided the number of car parking spaces may be reduced by 3)	1 space/ 10 units or 1 space/ 10 bedrooms, whichever is the greater
HEAI	LTH CARE FACILITIES:		
p.	Hospitals	1 space/ 350 m ² GFA	1 space/ 350 m ² GFA
q.	Other health care facilities if not specified above	1 space/ 25 m ² GFA	1 space/ 100 m ² GFA
INDU	USTRIAL ACTIVITIES:		
r.	Warehousing and distribution activities	1 space/ 2000 m ² GFA (1 space minimum)	4.5 spaces/ 1000 m ² GFA
s.	Other industrial activities, if not specified above	1 space/ 800 m ² GFA (1 space minimum)	11 spaces/ 800 m ² GFA
t.	Offices	5% of staff requirement (1 space minimum)	2.5 spaces/ 100 m ² GFA
u.	Public transport interchanges	Nil	Nil
v.	Reserves (if there is not a specified car parking requirement in this table for the activity on the reserve)	Nil	Nil
W.	Quarrying activity and ancillary aggregate processing activity	1 space/ 800 m ² GFA (1 space minimum)	11 spaces/ 800 m ² GFA

Independent Hearings Panel Christchurch Replacement District Plan

		Car parking spaces		
	Activity	Residents/ Visitors/ Students	Staff	
RESI	DENCES:			
x.	Boarding houses	1 car parking space/ 3 tenants	Nil	
y.	Care facilities (including the care facility component of retirement villages)	1 space/ 5 clients	1 space/ 6 clients	
Z.	Retirement village (excluding the care facility components)	1 space/ residential unit	Nil	
aa.	Sheltered housing	1 space/ 4 units	1 space/ resident staff unit	
bb.	Social housing	0.5 space/ 1 unit for units with only one bedroom, 1 space per unit for units with two or more bedrooms	Nil	
cc.	Residential activities provided under EDM and CHRM	1 space/ unit	Nil	
dd.	Student hostel accommodation	1 space/ 5 beds	1 space/ 20 beds	
ee.	Other residential activities, if not specified above	1 space/ unit, where that unit has less than 150 m ² GFA, 2 spaces/ unit otherwise	Nil	
RETA	AL ACTIVITIES AND COMMER	CIAL SERVICES:		
ff.	Food and beverage outlets	9 spaces/ 100 m ² PFA (2 spaces minimum)	1 space/ 100 m ² PFA (2 spaces minimum)	
gg.	Motor servicing facility	2.5 spaces/ workbay	1 space/ workbay	
hh.	Factory shops, retail activities in retail park zones	18 spaces/ 1000 m ² GLFA	10% of visitor requirements	
ii.	Other retail activities or commercial services, if not specified above	 4 spaces/100 m² GLFA for the first 20,000 m² GLFA; and 3.3 spaces/100 m² GLFA for the next 10,000 m² GLFA; and 3 spaces/100 m² GLFA thereafter. 3 spaces/100m² GLFA of any outdoor display area 	0.5 spaces/ 100 m² GLFA	
jj.	Service stations	1 per 100 m ² GLFA	1 per 100 m ² GLFA	
kk.	Spiritual facilities	0 spaces for the first 300 m ² PFA (of the largest room); and 1 space/ 20 m ² PFA (of the largest room) for the next 300m ² ; and 1 space/ 10 m ² PFA (of the largest room) thereafter.	10% of visitor requirement	

Independent Hearings Panel Christchurch Replacement Dist

	A _ 4	Car parking spaces		
	Activity	Residents/ Visitors/ Students		
11.	Trade suppliers	1.75 space/ 100 m ² GLFA	0.25 space/ 100 m ² GLFA	
mm.	Utilities (that have no permanent staff)	Nil	Nil	
nn.	Yard-based suppliers	1 space/ 100 m ² GLFA	1 space/ 100 m ² GLFA	

Note: Appendix 7.14 contains parking reduction adjustment factors that can be considered for reducing parking requirements through the resource consent process.

Table 7.3 – Minimum number of mobility car parks required

	Total number of car park spaces being provided (excluding private car parks for residential units).	Minimum number of mobility car parks
a.	1 – 20	1
b.	21 - 50	2
с.	> 50	2 for the first 50 car park spaces + 1 additional mobility car park for every additional 50 car parks

k. Rule 7.4.2.1 requires all buildings with a GFA greater than 2,500 m² to provide mobility parking spaces, even if no other parking spaces are provided. If no other car parks are provided, the amount of mobility car park spaces required shall be calculated by determining how many mobility car park spaces would be required if one standard parking space per 100 m² GFA were provided.

Table 7.4 – Minimum car park dimensions

	Type of use	Parking angle	Parking stall width (metres) (refer to q)	Aisle width (metres) (refer to Note 4)	Parking stall depth (metres) (refer to r)	Over hang (metres)	Total width (stall depth and aisle width) (metres)
a.	Long term (refer to Note 1)	0.00	2.4	6.6	5.0	0.6	11.6
b.	Medium term (refer to Note 2)	90°	2.5	6.4 5.0	5.0		11.4

	Type of use	Parking angle	Parking stall width (metres) (refer to q)	Aisle width (metres) (refer to Note 4)	Parking stall depth (metres) (refer to r)	Over hang (metres)	Total width (stall depth and aisle width) (metres)
c.	Short term (refer to Note 3)		2.6	6.2			11.2
d.	Mobility car parks		3.6	6.6			11.6
e.	Long term (refer to Note 1)		2.4	5.4			10.4
f.	Medium term (refer to Note 2)	60°	2.5	5.1	5.0	0.4	10.1
g.	Short term (refer to Note 3)		2.6	4.8			9.8
h.	Long term (refer to Note 1)	45°	2.4	4.5	5.0	0.4	9.5
i.	Medium term (refer to Note 2)		2.5	4.2			9.2
j.	Short term (refer to Note 3)		2.6	3.9			8.9
l.	Long term (refer to Note 1)		2.3	4.1			8.1
m.	Medium term (refer to Note 2)	30°	2.4	3.8	4.0	0.4	7.8
n.	Short term (refer to Note 3)		2.5	3.5			7.5
0.	Mobility car parks	Parallel	3.6	3.3 (one way) 5.5 (two way)	6.1		

	Type of use	Parking angle	Parking stall width (metres) (refer to q)	Aisle width (metres) (refer to Note 4)	Parking stall depth (metres) (refer to r)	Over hang (metres)	Total width (stall depth and aisle width) (metres)
р.	All users	Parallel	2.0	3.3 (one way) 5.5 (two way)	6.1		

- 1. Stall widths shall be increased by 300 millimetres where they abut permanent obstructions such as a wall, column or other permanent obstruction. Where there is such an obstruction on both sides of a parking space the minimum width shall be increased by 600mm.
- m. The stall depth may be reduced by the corresponding overhang length if a low kerb allows overhang, but this overhang shall not encroach any pedestrian facilities or required landscape areas.

Notes:

- 1. Long term parking: generally all day parking.
- 2. Medium term parking: generally two to four hour parking.
- 3. Short term parking: generally two hour parking or less.
- 4. Aisle widths for 90° parking allow for two-way operation. If not otherwise specified, all other aisle widths are given for one-way operation with forward entry to spaces.
- 5. Design guidance for parking areas in buildings may be obtained from the New Zealand Building Code D1/AS1: Access Routes or Australian/New Zealand Standard Offstreet Parking, Part 1: Car Parking Facilities, AS/NZS 2890.1:2004, and any subsequent amendments. Compliance with the Australian/ New Zealand Standard is recommended, but is not a requirement to achieve permitted activity status.

Independent Hearings Panel

Christchurch Replacement Dis

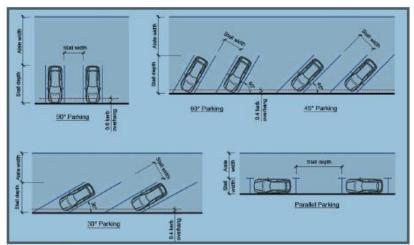


Figure 7.1: Car park dimensions

Appendix 7.2 – Cycle parking facilities

- a. The number of visitor cycle parks provided on the same site as the activity-shall be at least the minimum number of visitor cycle parks specified in Table 7.5.
 - i. when calculating the overall parking requirements for an activity the separation of areas into different activities will be required where the GFA of an activity (or PFA or other such measurement that the standards for the relevant activity is based upon) exceeds 10 per cent of the total GFA of the activity. The total parking requirement for any activity will be the sum of the parking requirements for each area.
 - i. where the calculation of the required parks results in a fractional space, any fraction that is less than one-half will be disregarded and any fraction of one-half or more will be counted as one space.
 - ii. where an activity falls under the definition of more than one activity in Table 7.5, then the higher parking requirement shall apply.
 - iii. where an activity does not fall within a particular category, the activity which is closest in definition shall apply.
- b. Stands shall be securely anchored to an immovable object.
- c. Stands shall support the bicycle frame and front wheel.
- d. Stands shall allow the bicycle frame to be secured.
- e. Cycle parking facilities shall be clearly signposted or visible to cyclists entering the site.
- f. Cycle parking facilities shall be located so as not to impede pedestrian thoroughfares including areas used by people whose mobility or vision is restricted.
- g. Cycle parking facilities shall be located so that the bicycle is at no risk of damage from vehicle movements within the site.

Independent Hearings Panel

Christch

- h. Cycle parking facilities shall be located as close as possible to and no more than 30 metres from at least one main pedestrian public entrance to the building/activity. However, the requirement to provide visitor cycle parking does not apply to a building on a key pedestrian frontage that has no setback from the road frontage, which results in there being no space for the visitor cycle parking to be provided within 30 metres of at least one main pedestrian public entrance. Within the Central City, any activity where the building has no road frontage setback for the entire length of the site visitor cycle parking is not required.
- i. Lighting must comply with the lighting requirements in Rule 7.4.2.6 a.
- j. Stands shall have the minimum dimensions in Figure 7.2 and within the Central City shall be designed to accommodate the turning path of a cycle as shown in Figure 7.2 a.
- k. Cycle parking facilities shall be available during the hours of operation and shall not be diminished by the subsequent erection of any structure, storage of goods, or any other use.

Note: Where there is more than one public entrance to the building, it is recommended that visitor cycle parking is apportioned between the entrances in accordance with their potential usage.

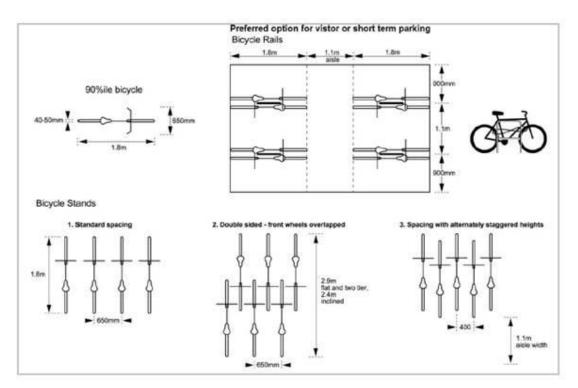


Figure 7.2 - Minimum cycle parking dimensions

- 1. Staff/residents/students cycle parking facilities shall be provided as follows:
 - i. The number of staff/residents/students cycle parks provided shall be at least the minimum number of staff/residents/students cycle parks in Table 7.5. Where an activity does not fall within a particular category, the activity which is closest in definition shall apply. Where the calculation of the required parks results in a fractional space, any fraction that is less than one-half will be disregarded and any fraction of one-half or more will be counted as one space.

Independent Hearings Panel

Christch

- ii. Staff/residents/students cycle parking facilities shall be located so it is easily accessible for staff, residents or students of the activity, except within the Central City staff cycle parking may be provided on a site within 200 metres of the site on which the activity is undertaken.
- iii. Staff/ residents/ tertiary students' cycle parking facilities shall be located in:
 - A. a covered area; and
 - B. a secure area, unless located in an area where access by the general public is generally excluded.

Note: It is recommended that cycle parking at schools is designed and managed to discourage theft of bicycles.

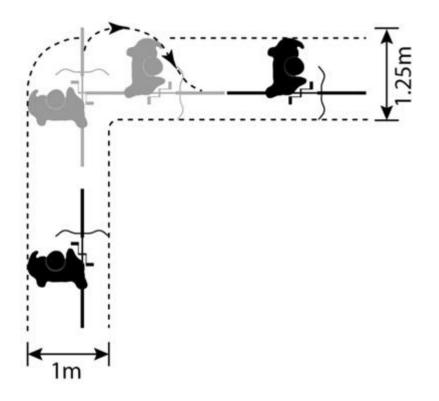
- iv. Where a stand is provided, it shall meet the visitor cycle parking requirements in (1) except for (e) and (h).
- v. Outside the Central City, the number of onsite cycle parking end of trip facilities provided shall be at least the minimum number of cycle parking end of trip facilities set out in Table 7.6.
- m. Full time equivalent student numbers for Tertiary Education and Research Activities shall be assessed annually as of 1 July, and shall be rounded to the nearest 100 FTE students. Any additional cycle facilities required shall be provided within 12 months of the date of assessment.

Note: Full-time equivalent student means the equivalent number of students based on the number of papers taken to complete a full time course in the normal time, divided by the actual number of students.

- n. For sites with activities that existed on 3 September 2010 (i.e. prior to the Canterbury earthquakes of 2010/2011), Table 7.5 shall be applied to the rebuild of that activity, as follows:
 - i. For the size of the activity's building floor area/ scale of the activity that existed on 3 September 2010, Table 7.5 does not apply, as long as the activity provides at least the same amount of on-site cycle parking that existed on 3 September 2010.
 - ii. For any addition to the size of the activity's building floor area/ scale of the activity that is an increase to what existed on 3 September 2010, Table 7.5 shall apply in respect of the increase.

Independent Hearings Panel

Christchurch Replacement Dist





Independent Hearings Panel Christchurch Replacement Dis

	Activity	Visitor cycle parks (within the Central City visitor spaces can be used by students)	Staff/ residents/ students cycle parks
EDUC	ATION ACTIVITIES		
a.	Pre-schools	1 space/ 10 children (Outside the Central City) 1 space/ 5 children (within the Central City)	1 staff space/ 3 FTE staff (Outside the Central City) 1 staff space/100 children (within the Central City)
		1 space/ 30 students (year 8 and below) (Outside the Central City) 1 space/ 5 children (within the Central City)	1 space/ 7 students (year 8 and below) (Outside the Central City) 1 staff space/ 100 students (within the Central City)
b.	Schools	1 space/ 100 students (year 9 and above) (Outside the Central City) 3 spaces/ 4 students (within the Central City)	1 space/ 5 students (year 9 and above) (Outside the Central City) 1 staff space/ 100 students (within the Central City)
с.	Tertiary education and research activities	1 space/ 100 FTE students (Outside the Central City) 1 space/ 4 FTE students (within the Central City)	1 staff space/ 4 FTE staff an 1 student space/ 4 FTE students (Outside the Centra City) 1 staff space/ 100 FTE students (within the Central City)
ENTE	RTAINMENT AND RECREATION	FACILITIES	
d.	Cinemas and theatres (small to medium venues up to 500 seats)	1 space/ 30 seats	1 space/ 1 screen
e.	Cinemas and theatres (large venues more than 500 seats)	1 space/ 60 seats	1 space/ 60 seats
f.	Museums and galleries	1 space/ 200 m ² PFA	1 space/ 1000 m ² PFA
		2	

Table 7.5 – Minimum numbers of cycle parks required

d.	Cinemas and theatres (small to medium venues up to 500 seats)	1 space/ 30 seats	1 space/ 1 screen
e.	Cinemas and theatres (large venues more than 500 seats)	1 space/ 60 seats	1 space/ 60 seats
f.	Museums and galleries	1 space/ 200 m ² PFA	1 space/ 1000 m ² PFA
g.	Libraries	1 space/ 100 m ² PFA	1 space/ 400 m ² PFA
h.	Gymnasiums (for public, or private club use), dance studios	1 space/ 50 m ² GFA	1 space/ 600 m ² PFA
i.	Sports courts (for public, or private club use)	1 space/ 150 m ² court area	1 space/ 500 m ² court area
j.	Sports fields (for public, or private club use)	10 spaces/ ha pitch area	5 spaces/ ha pitch area
k.	Swimming pools (for public, or private club use)	1 space/ 10 m ² pool area	1 space/ 500 m ² pool area

121

	Activity	Visitor cycle parks (within the Central City visitor spaces can be used by students)	Staff/ residents/ students cycle parks
1.	Other entertainment/ recreation facilities, if not specified above	1 space/ 50 m ² PFA	10% of visitor requirements
m.	Fire stations and ambulance stations	1 space/ emergency service vehicle bay	1 space/ emergency service vehicle bay
n.	Guest accommodation activities	1 space/ 20 bedrooms (Outside the Central City) 1 space/ 20 beds (except 1 space/ 30 bedrooms for Hotels) (within the Central City)	1 space/ 5 FTE staff (Outside the Central City) 1 space/ 80 beds (except 1 space/ 80 bedrooms for Hotels) (within the Central City)
HEAL	TH CARE FACILITIES		
0.	Hospitals	1 space/ 1000 m ² GFA	1 space/ 300 m2 GFA
p.	Other health care facilities, if not specified above	1 space/ 500 m ² GFA	1 space/ 300 m ² GFA
INDUS	STRIAL ACTIVITIES		
q.	Warehousing and distribution activities	1 space/ 2000 m ² GFA (1 space minimum)	1 space/ 1000 m ² GFA
r.	Other industrial activities if not specified above	1 space/ 1000 m ² GFA	1 space/ 500 m ² GFA
s.	Offices	20% of staff requirements (2 spaces minimum) (Outside the Central City) 1 space/ 500m2 GFA (within the Central City)	1 space/ 150 m ² GFA
t.	Quarrying activity and ancillary aggregate processing activity	Nil	Nil
u.	Reserves (if there is not a specified cycle parking requirement in this table for the activity on the reserve)	Nil	Nil
RESID	ENCES		
v.	Care facilities (including care facility components of retirement villages)	1 space/ 50 clients	1 space/ 30 clients

Independent Hearings Panel Christchurch Replacement District Plan

	Activity	Visitor cycle parks (within the Central City visitor spaces can be used by students)	Staff/ residents/ students cycle parks
w.	Retirement village (excluding care facility components)	1 space/ 10 units, for developments with 10 or more units	Nil
х.	Residential activities provided under EDM and CHRM	Nil	1 residents' space/dwelling without a garage
у.	Social housing	1 space/ 10 units, for developments with 10 or more units	1 residents' space/dwelling without a garage
z.	Student hostel accommodation	1 space/ 10 beds	1 space/ 3 beds
aa.	Other residential activities, if not specified above	1 space/ 20 units for developments with 20 or more units	1 space/ dwelling without a garage
RETAI	ACTIVITIES AND COMMERCIA	AL SERVICES	
bb.	Commercial services	1 space/ 500 m ² GFA	1 space/ 200 m ² GFA
cc.	Factory shops, retail activities in commercial retail park zones	1 space/ 1000 m ² GLFA	1 space/ 750 m ² GLFA
dd.	Food and beverage outlets	1 space/ 300 m2 PFA (Outside the Central City) 1 space/ 125m2 PFA (within the Central City)	1 space/ 100 m2 PFA (2 spaces minimum) (Outside the Central City) 1 space/ 400m2 PFA (within the Central City)
ee.	Other retail activities, if not specified above	1 space/ 300 m2 GLFA (Outside the Central City) 1 space/ 350m2 GLFA (within the Central City)	1 space/ 750 m2 GLFA (Outside the Central City) 1 space/ 200m2 GLFA (within the Central City)
ff.	Service stations	1 space/ 1000 m ² GLFA	1 space/ 750 m ² GLFA
gg.	Spiritual facility	1 space/ 100 m ² PFA	10% of visitor requirement
hh.	Trade suppliers	1 space/ 1000 m ² GLFA	1 space/ 750 m ² GLFA
ii.	Utilities (that have no permanent staff)	Nil	Nil
jj.	Yard based suppliers	1 space/ 1000 m ² GLFA	1 space/ 750 m ² GLFA

	Number of staff cycle parks required	Number of end of trip facilities required
kk.	1 - 10	None
11.	11 - 100	 shower¹ per every 10² staff cycle parks required locker³ per every staff cycle park provided
mm.	> 100	10 showers ¹ for the first 100 staff cycle parks required + 2 showers ¹ for each additional 50 ² staff cycle parks required 1 locker ³ per every staff cycle park provided

Table 7.6 - Minimum number of cycle parking end of trip facilities required for Commercial activities, Tertiary Education and research activities and Hospitals

¹ Showers only need to be shown on building consent plans. If the activity requires a resource consent, the location and design of any required showers do not need to be shown at that stage as long as the application states the number of showers proposed to be provided.

 2 Where the calculation of the required showers results in a staff cycle space value that is not a round number of 10, any value that is 4 or less will be disregarded and any value 5 or more will be counted as one shower.

³ The minimum internal dimensions of a single locker shall be: height - 85 centimetres, depth - 45 centimetres, width - 20 centimetres

Independent Hearings Panel

Christchurch Replacement Dist

Appendix 7.3 – Loading areas

- a. The minimum number of onsite loading spaces provided shall be in accordance with Table 7.7. Where an activity does not fall within a particular category, the activity which is closest in definition shall apply. Where the calculation of the required loading space results in a fractional space, any fraction that is less than one-half will be disregarded and any fraction of one-half or more will be counted as one space.
 - i. The loading space requirements listed in Table 7.7 are categorised by activity. When calculating the overall loading space requirements for an activity the separation of areas into different activities will be required where the GFA of an activity (or PFA or other such measurement that the standards for the relevant activity is based upon) exceeds 10 per cent of the total GFA of the activity. The total loading space requirement for any activity will be the sum of the loading requirements for each area.
 - ii. Where an activity falls under the definition of more than one activity in Table 7.7, then the higher loading space requirement shall apply.
 - iii. Any space required for loading other than for a residential activity, fire stations and ambulance stations shall be available during the hours of operation and shall not be diminished by the subsequent erection of any structure, storage of goods, or any other use.
 - Full time equivalent student numbers for Tertiary Education and Research Activities shall be assessed annually as of 1 July, and shall be rounded to the nearest 100 FTE students. Any additional loading spaces required shall be provided within 12 months of the date of assessment.

Note: Full-time equivalent student means the equivalent number of students based on the number of papers taken to complete a full time course in the normal time, divided by the actual number of students.

- v. For sites with activities, listed under Rule 7.4.2.3(a), that existed on 3 September 2010 (i.e. prior to the Canterbury earthquakes of 2010/2011), Table 7.7 shall be applied to the rebuild of that activity, as follows:
 - A. For the size of the activity's building floor area/ scale of the activity that existed on 3 September 2010, Table 7.7 does not apply, as long as the activity provides at least the same amount of on-site loading spaces that existed on 3 September 2010.
 - B. For any addition to the size of the activity's building floor area/ scale of the activity that is an increase to what existed on 3 September 2010, Table 7.7 shall apply in respect of the increase.

Independent Hearings Panel

Christchurch Replacement District Pla

vi. Within the Central City, no loading is required where a suitable on or off-street loading facility is provided within 50 metres of any part of the site and the route between the loading facility and the site does not require crossing any road. Use of an off-street loading facility on a separate site by an activity must be protected for the use of that activity (and any future activity on the site) by an appropriate legal instrument. A copy of the appropriate legal instrument shall be provided to Council for its records.

Table 7.7 – Minimum numbers of loading spaces required

	Activity	Number of heavy vehicle bays to be provided	Number of 99 percentile vehicle bays to be provided
EDUC	ATION ACTIVITIES:		
i.	Schools and pre-schools	With 100 or more students: 1 bay	With 20 pupils or more, but less than 100: 1 bay With 100 or more students: 1 bay/100
			students 1 bay/100
ii.	Tertiary education and research activities	1 bay per site	1 bay/100 FTE students
ENTE	RTAINMENT AND RECREATION	FACILITIES:	
iii.	Cinemas	1 bay per cinema complex	Nil
iv.	Theatres	1 bay per theatre	Nil
v.	Gymnasium (for public, or private use), dance studios	1/8,000 m² GFA	Nil
vi.	Sports courts (for public, or private use)	Nil	Nil
vii.	Sports fields (for public, or private use)	Nil	Nil
viii.	Swimming pools (for public, or private use)	1 bay/ 2000 m ² pool area	Nil
iv.	Other entertainment/ recreation facilities, if not specified above Nil		1 bay/2000 m ² PFA
X.	Fire stations and ambulance stations	1 bay per site	Nil
GUES	T ACCOMMODATION ACTIVITIE	S:	
xi.	Hotels	1 bay/ 100 bedrooms (for the first 300 bedrooms, nil thereafter)	1 bay /50 bedrooms
xii.	Other guest accommodation activities, if not specified above	1 bay/ 100 units or 100 bedrooms, whichever is the greater (for the first 200 units or 200 nil thereafter)	1 bay/50 units or 50 bedrooms, whichever is the greater
HEAL	TH CARE FACILITIES:		
xiii.	Hospitals	1/ bay 8,000 m ² GFA	Nil
xiv.	Other health care facilities, if not	Nil	Nil

	Activity Number of heavy vehicle bays to be provided		Number of 99 percentile vehicle bays to be provided		
	specified above				
	INDUSTRIAL ACTIVITIES:				
xv.	Warehousing and distribution activities	1 bay/ 1,000 m ² GFA (up to 2,000 m ² GFA); 1 bay/ 2,000 m ² GFA (for 2,000 m ² - 10,000 m ² GFA); and 1 bay/ 2,750 m ² GFA (after 10,000 m ² GFA).	Nil		
xvi	Other industrial activities, if not specified above	1 bay/ 1,000 m ² GFA	Nil		
xvii.	Offices	1 bay/ 8,000m ² GFA (up to 16,000 m ² GFA); and 1 bay/ 20,000 m ² GFA (after 16,000 m ² GFA).	1 bay/ 8,000 m ² GFA		
xviii.	Public transport interchanges	Nil	Nil		
xix.	Quarrying activity and ancillary aggregate processing activity	Nil	Nil		
XX.	Reserves (if there is not a specified loading requirement in this table for the activity on the reserve)	Nil	Nil		
RESIDI	RESIDENCES:				
xxi.	Care facilities	Nil	One for care facilities with more than 20 clients		
xxii.	Student hostel accommodation	1 bay per hostel	1 bay/100 beds		
xxiii.	Other residential activities, if not specified above	Nil	Nil		
RETAI	RETAIL ACTIVITIES AND COMMERCIAL SERVICES:				
xxiv.	Food and beverage outlets	1 bay/1000 m² PFA	Nil		
xxv.	Other retail activities or commercial services, if not specified above	1 bay/ 1600 m ² GLFA for the first 6,400 m ² GLFA, and 1/ 5,000 m ² GLFA thereafter.	Nil		
xxvi.	Service stations	1 unmarked bay for fuel deliveries	Nil		

	Activity	Number of heavy vehicle bays to be provided	Number of 99 percentile vehicle bays to be provided
xxvii.	Spiritual facilities	Nil	1 loading space/ site
xxviii	Trade suppliers	1 bay/ 1600 m ² GLFA for the first 6,400 m ² GLFA, and 1/ 5,000 m ² GLFA thereafter.	Nil
xxix.	Utilities (that have no permanent staff)	Nil	Nil
xxx.	Yard based suppliers	1 bay/ 1600 m ² GLFA for the first 6,400 m ² GLFA; and 1/ 5,000 m ² GLFA Thereafter.	Nil

b. Minimum loading area dimensions:

i. A heavy vehicle bay shall comply with one of the following vehicle sizes in Table 7.8 (depending on the largest vehicle expected to use the loading space). For commercial and industrial sites where waste collection occurs internally, a loading space and associated manoeuvring area large enough to accommodate a medium rigid vehicle must be allowed for.

Table 7.8 – Loading space dimensions for Heavy Vehicle Bays

	Largest vehicle expected to use the loading space	Minimum dimensions (metres)	Minimum dimensions (if loading space is parallel to the access to the loading space) (metres)	Associated manoeuvring areas shall be designed to accommodate the minimum turning area shown in:
i.	Small rigid vehicle	3.5 x 6.4	3.5 x8.4	Figure 7.3
ii.	Medium rigid vehicle	3.5 x 8.8	3.5 x 10.8	Figure 7.4

ii. A 99 percentile vehicle bay shall be designed to the following minimum standards in Table 7.9:

	Minimum dimensions (metres)	Minimum dimensions (if loading space is parallel to the access to the loading space) (metres)	Associated manoeuvring areas shall be designed to accommodate the minimum turning area shown in:
i.	3.5 x 5.2	3.5 x 7.2	Appendix 7.5

Table 7.9 – Loading	y space dimens	sions for 99) nercentile	vehicle bay
Laste its Llouding	, space annen		per comune	, childle say

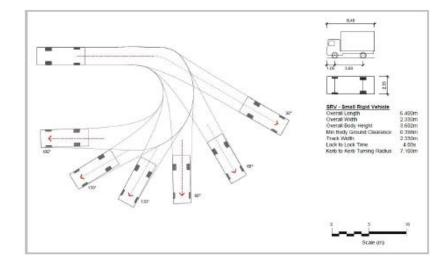


Figure 7.3 - Turning area for Small Rigid Vehicles

[The Council is directed to prepare a more legible diagram for Figure 7.3]

Note: The source of this tracking curve is from Australian Standard Parking Facilities Part 2: Off street commercial vehicle facilities, AS 2890.2:2002

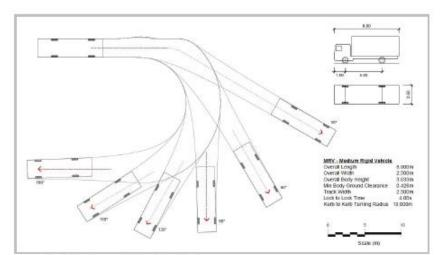
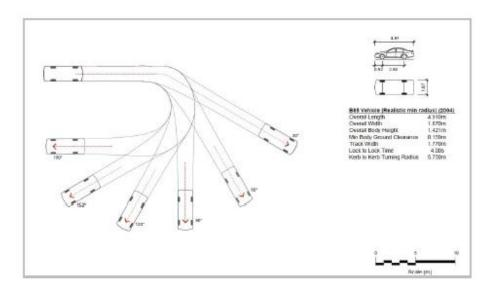


Figure 7.4 - Turning area for Medium Rigid Vehicles

Note: The source of this tracking curve is from Australian Standard Parking Facilities Part 2: Off street commercial vehicle facilities, AS 2890.2:2002.

Note:

 Design guidance for commercial vehicle access and parking may be obtained from the Australian Standard Parking Facilities Part 2: Off street commercial vehicle facilities, AS 2890.2:2002, and any subsequent amendments. Please note compliance with AS 2890.2:2002 is recommended, but is not a requirement to achieve permitted activity status.



Appendix 7.4 – 85 percentile design motor car

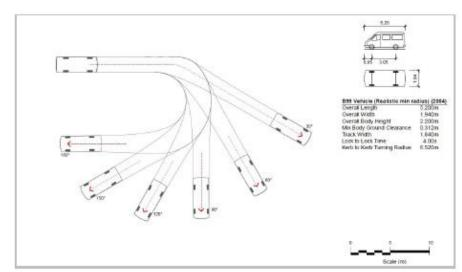
Figure 7.5 - 85 percentile design motor car

[The Council is directed to prepare a more legible diagrams for Figures 7.5 and 7.6]

Note: The source of this tracking curve is from Australian/New Zealand Standard Offstreet Parking, Part 1: Car Parking Facilities, AS/NZS 2890.1:2004.

Independent Hearings Panel

Christch



Appendix 7.5 – 99 percentile design vehicle

Figure 7.6 - 99 percentile design vehicle

Note: The source of this tracking curve is from Australian/New Zealand Standard Offstreet Parking, Part 1: Car Parking Facilities, AS/NZS 2890.1:2004.

Appendix 7.6 – Manoeuvring for parking and loading areas

- a. Parking spaces shall be located so as to ensure that no vehicle is required to carry out any reverse manoeuvring when moving from any vehicle access to any parking spaces, except for parallel parking spaces.
- b. Parking and loading spaces shall be located so that vehicles are not required to undertake more than one reverse manoeuvre when manoeuvring out of any parking or loading space.
- c. For any activity, the vehicle access manoeuvring area shall be designed to accommodate the 85th percentile design motor car, as specified in Appendix 7.4, as a minimum.

Appendix 7.7 – Access design and gradient

- a. All vehicle access to and within a site shall be in accordance with the standards set out in Table 7.10 below.
- b. Any vehicle accesses longer than 50 metres and with a formed width less than 5.5 metres wide shall provide passing opportunities (with a minimum width of 5.5 metres) at least every 50 metres, with the first being at the site boundary.
- c. Where a vehicle access serves nine or more parking spaces or residential units and there is no other pedestrian and/or cycle access available to the site then a minimum 1.5 metres wide space for pedestrians and/or cycle shall be provided and the legal width of the access shall be increased by 1.5 metres.

- d. All vehicle access to and within a site in a residential zone shall allow clear visibility above 1 metre for a width of at least1.5 metres either side of the entrance for at least 2 metres measured from the road boundary.
- e. Where parking spaces are provided in separate areas, then the connecting vehicle access between the parking areas shall be in accordance with the standards in Table 7.10 based on the number of parking spaces served.
- f. The minimum and maximum widths shall be measured at the road/property boundary and apply within the site until the first vehicle control point.
- g. For the purposes of access for firefighting, where a building is either:
 - i. located in an area where no fully reticulated water supply system is available; or
 - ii. located further than 75 metres from the nearest road that has a fully reticulated water supply system including hydrants (as required by NZS 4509:2008),

vehicle access shall have a minimum formed width of 3.5 metres and a height clearance of 4 metres. Such vehicle access shall be designed to be free of obstacles that could hinder access for emergency service vehicles.

- h. In car park buildings there shall be a vertical clearance of not less than 2.5m above car park spaces for people whose mobility is restricted, and along the full length of any accessible route providing vehicular access to those car park spaces.
- i. Where a mix of activities is proposed, the largest relevant dimension is applicable.
- j. Emergency service facilities do not need to comply with the maximum formed width, unless located on a key pedestrian frontage.
- k. In Central City, height refers to the minimum clear height from the surface of the formed access.

Notes:

- 1. See Rule 7.4.2.4 for when onsite manoeuvring is required.
- 2. The difference between minimum formed width and minimum legal width may be utilised for planting.

Table 7.10 – Minimum requirements for private ways and vehicle access

	Activity	Number of marked parking spaces provided (For residential activities, the number of residential units)	Minimum legal width (metres)	Minimum formed width (metres) (refer to a)	Maximu m formed width (metres)	Central City Height (metres)
i.	Residential activity and offices	1 to 3	3.0 (refer to iii)	2.7	4.5	3.5
ii.	Residential activity and offices	4 to 8	3.6 (refer to iii)	3.0	6.0	4.0

	Activity	Number of marked parking spaces provided (For residential activities, the number of residential units)	Minimum legal width (metres)	Minimum formed width (metres) (refer to a)	Maximu m formed width (metres)	Central City Height (metres)
iii.	Residential activity and offices	9 to 15	5.0 (refer to ii and iii)	4.0	6.0	4.0
iv.	All other activities	1 to 15 ¹	5.0 (refer to ii)	4.0	7.0	4.0
v.	All activities	More than 15	6.5 (refer to ii)	5.5	9.0	4.0

¹ Any activity that has 1 to 15 parking spaces, but requires a swept path of 9 metres for a large vehicle, shall comply with row v. unless located on a Key Pedestrian Frontage.

Any access located on a Central City 'Active Frontage and Verandas' as shown on the planning maps shall have a maximum formed width of 7 metres.

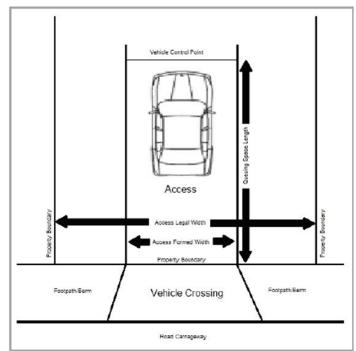


Figure 7.7- Explanation of the Location of Access Design Standards

1. The maximum gradient at any point on a vehicle access shall be in accordance with Table 7.11, except a maximum gradient of 1 in 5 (minimum 4.0 metres long transition ramps for a change of grade 1 in 8 or greater) shall apply for accesses that are identified in a (vi).

Table 7.11 - Maximum gradients for vehicle access

Length	Gradient
Up to 20 metres ¹	1 in 4 (25%)
More than 20 metres	1 in 5 (20%)

Straight Ramps - Private car parks or residential activities

Length	Gradient
Up to 20 metres	1 in 5 (20%)
More than 20 metres	1 in 6 (16.7%)

¹ For access to 1 or 2 car parks the maximum gradients can be 1 in 4 (25%) for any length

m. The maximum change in gradient without a transition shall be no greater than 1 in 8 (12.5%). Changes of grade of more than 1 in 8 (12.5%) shall be separated by a minimum transition length of 2 metres (see Figure 7.8 for an example).




Figure 7.8 Example of correct and incorrect vehicle access gradient transition.

- n. Where the gradient exceeds 1 in 10 (10%) the vehicle access is to be sealed with a surface that enables safe access in wet or icy conditions.
- o. Where a vehicle access serves more than six car parking spaces (or more than six residential units) and a footpath is provided on the frontage road, the gradient of the first 4.5 metres measured from the road boundary into the site shall be no greater than 1 in 10 (10%) (see Figure 7.9 for an example).

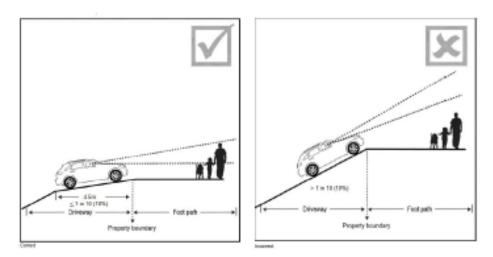


Figure 7.9 - Example of correct and incorrect vehicle access gradients in relation to footpaths.

Appendix 7.8 – Queuing spaces

- a. Onsite queuing spaces shall be provided for all vehicles entering a parking or loading area in accordance with Table 7.12.
- b. Queuing spaces shall be available during hours of operation.
- c. Where the parking area has more than one access the number of parking spaces may be apportioned between the accesses in accordance with their potential usage for the calculation of the queuing space.
- d. Queuing space length shall be measured from the road boundary to the nearest vehicle control point or point where conflict with vehicles already on the site may arise (see Figure 7.7).

dependent Hearings Panel

Christchurch Replac

Table 7.12 – Queuing spaces

		Minimum queuing space (metres), if access serves:			
	Number of parking spaces provided (For residential activities – the number of residential units)	Car parks accessed from local and collector roads and local distributor roads	Car parks accessed from main distributor and arterial roads		
i.	4 - 10	0	6.0		
ii.	11 – 20	6.0	12.0		
iii.	21 - 50	21 - 50 12.0			
iv.	51 - 100	18	.0		
v.	101 – 150	18.0			
vi.	151 or over	24.0			

Appendix 7.9 – Visibility splay

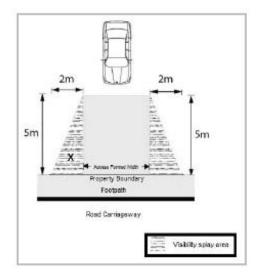


Figure 7.10 - Visibility splay measurement

[The Council is directed to prepare a more legible diagram for Figure 7.10]

a. The visibility splay areas (as shown on Figure 7.10) are to be kept clear of obstructions in all cases for visibility reasons. Landscaping or other features may be contained within the visibility splay areas, as long as it does not exceed 0.5 metres in height.

b. If the access is 4.5 metres wide or greater, and the access provides for two-way traffic flow, then there is no requirement to provide a visibility splay on the side of the access marked with an 'X' in Figure 7.10.

Appendix 7.10 – Design of rural vehicle crossings

a. Design for vehicle crossings on arterial roads and collector roads with a speed limit of 70km/hr or greater shall comply with the relevant figure in accordance with Table 7.13.

	Heavy vehicle movements per week	Volume of traffic using the vehicle crossing per day	Is the vehicle crossing located on a state highway?	Which figure to use for vehicle crossing design
a.	≤1	1 - 30	No	7.11
b.	≤1	1 - 30	Yes	7.13
c.	≤1	31 - 100	Yes or No	7.13
d.	> 1	1 - 30	Yes or No	7.12
e.	> 1	31 - 100	Yes or No	7.13

Table 7.13 – Design of rural vehicle crossings

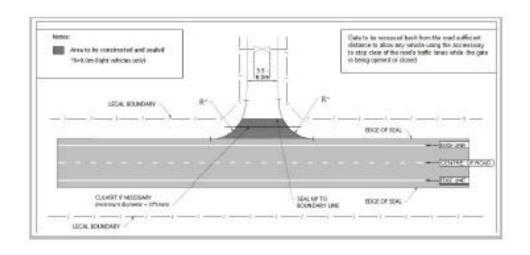


Figure 7.11

[The Council is directed to provide titles for Figures 7.11 to 7.13]

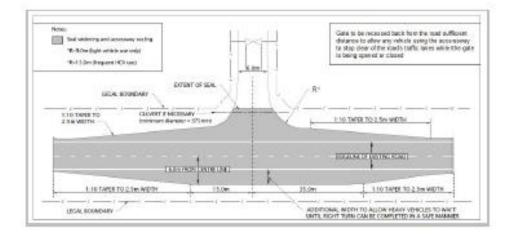


Figure 7.12

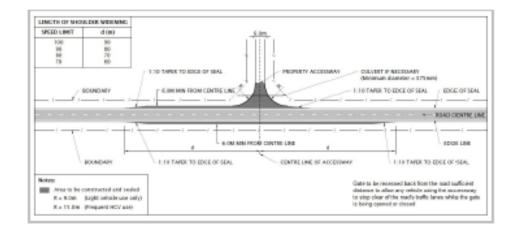


Figure 7.13

Notes:

- 1. R radius
- 2. HCV = Heavy commercial vehicle (see 'heavy vehicle' for definition)

Appendix 7.11 – Standards for the location of vehicle crossings

a. Vehicle crossings to a frontage road with a speed limit of 70 Km/hr or greater shall have a minimum spacing to an adjacent vehicle crossing on the same side of the frontage road, on the same or an adjacent site, in accordance with the minimum distances set out in Table 7.14.

Table 7.14 – Minimum distance between	vehicle crossings	(distance in metres)
---------------------------------------	-------------------	----------------------

	Type of road frontage				
	Frontage road speed limit (km/h)	Arterial	Collector	Local	
i.	70	40	40	40	
ii.	80	100	70	50	
iii.	90	200	85	65	
iv.	100	200	105	80	

- b. Where the boundaries of a site do not enable any vehicle crossing to conform to the above distances, a single vehicle crossing for the site may be constructed in the position which most nearly complies with the provisions of Table 7.14.
- c. The maximum number of vehicle crossings permitted on each road frontage of any site shall be in accordance with Table 7.15 a. (outside the Central City) and Table 7.15 b. (within the Central City).

Table 7.15 a – Maximum number of vehicle crossings outside the Central City

	Type of road frontage				
	Frontage length (metres)	Local and collector	Minor arterial	Major arterial	
i.	0-16	1	1	1	
ii.	> 16 - 60	2	1	1	
iii.	> 60 - 100	2	2	1	
iv.	> 100	3	2	2	

	Type of road frontage				
	Frontage length (m)	Inner Core Streets (See Figure 7.13i)	Arterial Route	All other streets	
i.	0 - 16	1	1	1	
ii.	> 16 - 60	1	1	2	
iii.	> 60 - 100	1	1	2	
iv.	> 100	2	2	2	

Table 7.15 b – Maximum number of vehicle crossings within Central City

d. Any part of a vehicle crossing shall not be located closer to the intersection of any roads than the distances specified in Table 7.16.a (outside the Central City) and Table 7.16 b (within the Central City).

Table 7.16 a – Minimum distance of vehicle crossings from intersections outside of the Central City

		Speed limit	z < 70 km/h		
	Intersecting road type (distance in metres)				
	Frontage road	Arterial	Collector	Local	
i.	Arterial	30	30	30	
ii.	Collector	20	20	10	
iii.	Local 20 15 10 Speed limit 70 – 90 km/h				
	Int	ersecting road typ	e (distance in metres)		
	Frontage road	Arterial	Collector	Local	
iv.	Arterial	100	100	100	
v.	Collector	45	45	45	
vi.	Local	45	45	45	
		Speed limit	z > 90 km/h		
	Intersecting road type (distance in metres)				

	Frontage road	Arterial	Collector	Local
vii.	Arterial	200	200	200
viii.	Collector	60	60	60
ix.	Local	60	60	60

Table 7.16 b Minimum distance of vehicle crossings from intersections within the Central City

	Inter	rsecting road	type (distance in	metres)	
	Frontage road	Arterial Route	Main Distributor Street	Local Distributor Street	Local Street
i.	Arterial Route	45	30	30	25
ii.	Main Distributor Street	30	30	30	60
iii.	Local Distributor Street	30	30 outside the Core 15 within the Core	30 outside the Core 15 within the Core	10 outside the Core 6 within the Core
iv.	Local Street	15	15 outside the Core 10 within the Core	15 outside the Core 10 within the Core	10 outside the Core 6 within the Core

Independent Hearings Panel Christchurch Replacement District Plan

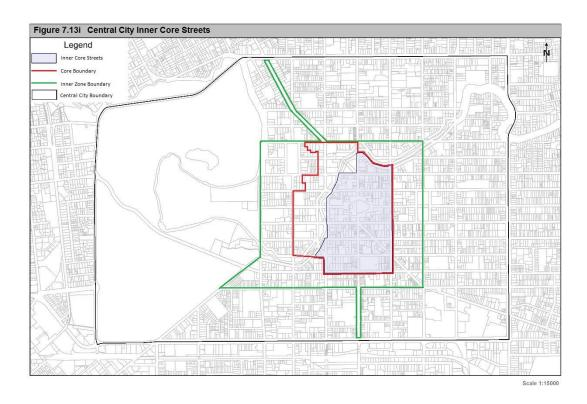


Figure 7.13 i Inner Core Streets

- e. Where the boundaries of a site do not enable any vehicle crossing to conform to the above distances, a single vehicle crossing may be constructed in the position which most nearly complies with the provisions of Table 7.16 a. (outside the Central City) and Table 7.16 b. (within the Central City).
- f. The measurement of the distances between the vehicle crossings and intersections shall be in accordance with Figure 7.14 a. (outside the Central City) and Figure 7.14 b. (within the Central City).

Independent Hearings Panel

Christchurch Replac

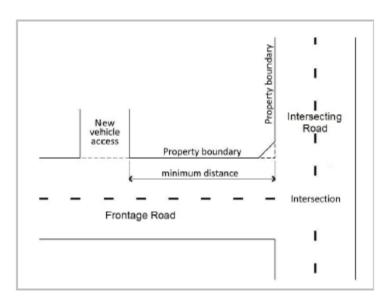


Figure 7.14 a. — Minimum distance of vehicle crossings from intersections outside the Central City

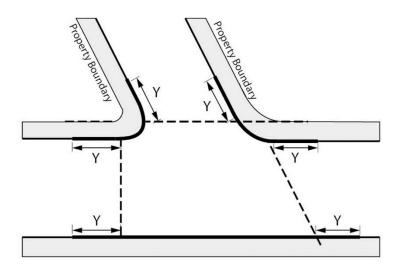


Figure 7.14 b- Minimum distance of vehicle crossings from intersections within the Central City

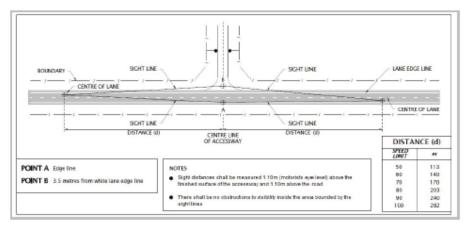


Figure 7.15- Minimum sight lines for vehicle crossing for rural roads

Appendix 7.12 – Road classification system

The purpose of Appendix 7.12 is to outline the Road Classification System, which is used to distinguish roads into categories, as some of the rules in the District Plan only apply to some of the roads in a particular category.

1. Description of the Road Classification System

Functional hierarchy (Movement and Place Functions):

The Road Classification System (based on the Road Classification System adopted in the Christchurch Transport Strategic Plan) presents a dual role for roads by applying a 'place' (land use) function for roads, alongside a 'movement' (or link) function.

The Road Classification System in the Christchurch Transport Strategic Plan has been simplified for use in the District Plan. The traditional four 'movement' function categories remain (Major Arterial, Minor Arterial, Collector and Local) to show the role that the road plays in moving people and goods around the transport network. Some roads have changed their classification from the previous District Plans as changes to the network have occurred over the last few years. Within the Central City the collector category is referred to and further distinguished as Main Distributors and Local Distributors to be consistent with the Christchurch Central Recovery Plan.

In addition to the four 'movement categories', four 'place categories' now sit within the system to reflect the different 'place' requirements: Rural, Industrial, Residential, and Centres. These additions to the categories take into account the surrounding land use, and show the role the road plays in contributing to the amenity values, identity and public space of the adjoining area. All of the Central City is classified as within the centres category. However it is referred to and further distinguished as Outer Zone, Inner Zone and Core to be consistent with the Christchurch Central Recovery Plan.

When the four place types are combined with the four levels of movement function, a twodimensional array, or 'matrix', with 16 potential cells is created. This gives roads a dual classification, of one 'place' function and one 'movement' function. This ensures, for example, that arterial roads in residential areas are managed differently to reflect their context in a different manner than arterial roads in industrial areas or local roads in residential areas.

Independent Hearings Panel

Christchurch Replacement Dis

Use hierarchy (modal networks):

In addition to the functional hierarchy, a road use hierarchy has also been defined within the Christchurch Transport Strategic Plan. These networks highlight that different modes of transport have different priorities within the network. There are five modal networks defined in the Christchurch Transport Strategic Plan:

- i. the cycle network of major, local and recreational cycle routes (including on and off road cycle ways, and cycle ways within rail corridors);
- ii. the core public transport route network;
- iii. the walking network;
- iv. the freight network (including the rail network); and
- v. the strategic road network.

These networks are not specifically shown in the District Plan as they will be subject to change over time. However, they are an important part of Christchurch's transport network and will be considered as part of the Integrated Transport Assessment process.

In addition to the classification system the Christchurch Transport Strategic Plan highlights the need to manage the road network more efficiently. The Christchurch Network Management Plan is being developed to guide how the network will be managed based on user priority and the time of day, to reflect the different demands that occur on the networks and the importance of prioritising users during different times of the day.

Note that Appendix 8.6.3 of Chapter 8 contains the standards for new roads.

2. Summary of the Road Classification categories

Each road will have a dual classification both a 'movement' and 'place' classification (see Figures 7.17 (a-f) for maps of the road classification). The 'movement' and 'place' function categories are described in Table 7.17.

	Movement function category	Explanation
i.	Major arterial roads	State Highways and key roads in Christchurch District that cater especially for longer trips. Major Arterial Roads are the dominant elements of the roading network which connect the major localities of the region, both within and beyond the main urban area, and link to the most important external localities. Some major arterials, particularly some state highways, serve an important bypass function within Christchurch District, directing traffic through it to areas beyond. They are managed to minimise adverse effects from access on network efficiency. All motorways within Christchurch District are classified as major arterial roads.
ii.	Minor arterial roads	Roads that provide connections between major arterial roads and the major rural, suburban and industrial areas and commercial centres. Generally, these roads cater for trips of intermediate length. They will generally connect to other minor and major arterial roads and to collector roads. Arterial roads

Table 7.17 Explanation of movement and place categories

145

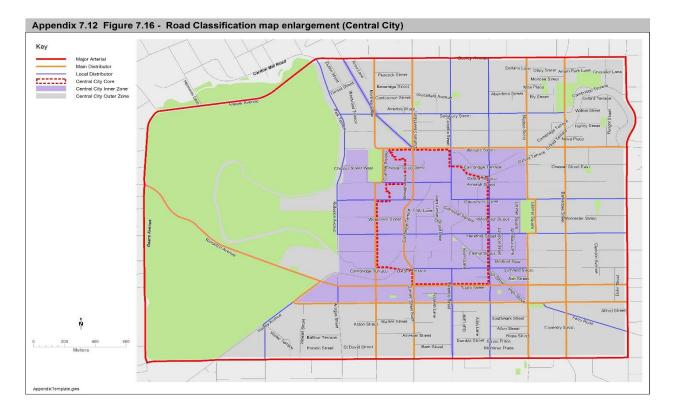
	Movement function category	Explanation
		provide the most important movement function and as such require the highest degree of movement function protection. They may also define the boundaries of neighbourhood areas.
iii.	Collector roads	Roads that distribute and collect local traffic between neighbourhood areas and the Arterial road network. These are of little or no regional significance, except for the loads they place on the Arterial road network. They link to the Arterial road network and act as local spine roads, and often as bus routes within neighbourhoods, but generally do not contain traffic signals. Their traffic movement function must be balanced against the significant property access function which they provide. Collector roads within the central city are known as distributor roads. These roads have a similar 'movement' function to the distributor streets in the Central City, which are shown in the Christchurch Central Recovery Plan.
iv.	Main Distributor Streets (within Central City only)	A specific type of collector road which form key movement corridors into the Central City from the surrounding areas. Main Distributor Streets are the second highest order link types within the Central City and form key movement corridors within the Central City from surrounding areas.
V.	Local Distributor Streets (within Central City only)	A specific type of collector road which are important for distribution of traffic to parking precincts or provide for public transport movements. Local distributor streets are the third highest order link types and are important for the distribution of traffic to parking precincts, or to provide for public transport movement.
vi.	Local roads	All other roads in Christchurch District. These roads function almost entirely for access purposes and are not intended to act as through routes for motor vehicles.
	Place function cat	egory (outside the Central City)
vii.	Urban (Centres)	Any road that is adjacent to a Commercial Zone. These are the areas which are shown as the Urban (Centres) Place Type on the Road Classification Maps (Figures 7.17(a - f)).
viii.	Urban (Industrial)	Any road that is adjacent to an Industrial Zone. These are the areas which are shown as the Urban (Industrial) Place Type on the Road Classification Maps (Figures $7.17(a - f))^1$.
ix	Urban (Residential)	All other roads within the existing urban area as defined by Map A of Chapter 6 of the Canterbury Regional Policy Statement, as well as roads that are adjacent to any other Residential Zone in Christchurch District. These are the areas which are shown as the Urban (Residential) Place Type on the Road Classification Maps (Figures 7.17(a - f)).
х.	Rural	All roads outside the existing urban area as defined by Map A of Chapter 6 of the Canterbury Regional Policy Statement, except for roads adjoining to any Residential, Industrial, and/or Commercial Zone in Christchurch District. Rural roads are generally the roads classified as rural or semirural in the road classification system in the Christchurch Transport Strategic Plan.
	Place Function Ca	ntegory (within the Central City)
xi.	Core	Any road within the core as shown on Figure 7.16
xii.	Inner zone	Any road that is within an area bordered by Kilmore, Madras, St Asaph Streets and the eastern edge of Hayley Park, and also all of Victoria Street, and

Independent Hearings Panel Christchurch Replacement Dis

	Movement function category	Explanation
		Colombo Street between St Asaph St and Moorhouse Ave. This area is shown on the Road Classification Map - Figure 7.16.
xiii.	Outer zone	Any other road within the Central City.

¹ If a road is adjacent to a Commercial Zone on one side of the road and adjacent to an Industrial Zone on the other side of the road, then the place function is Urban (centres).

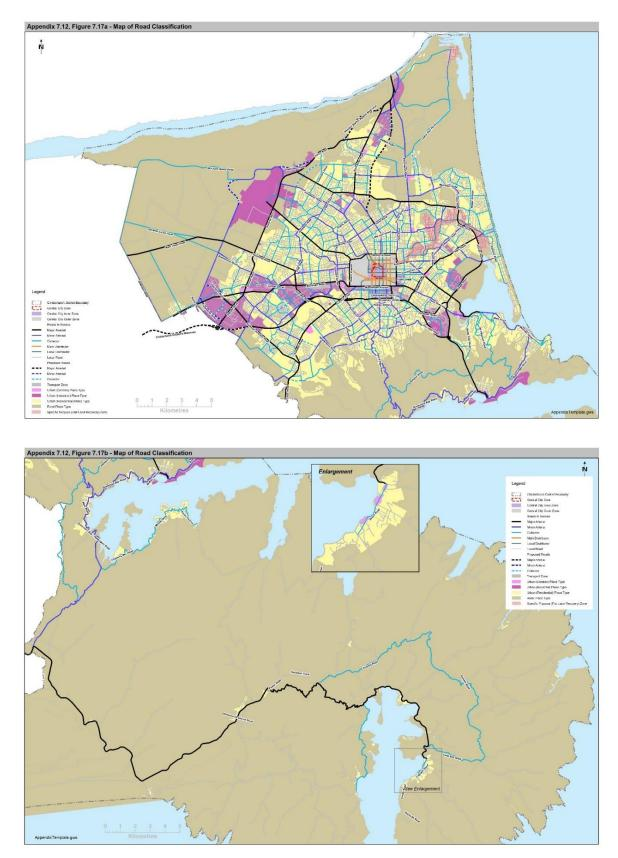
Figure 7.16: Central City Road Classification Map

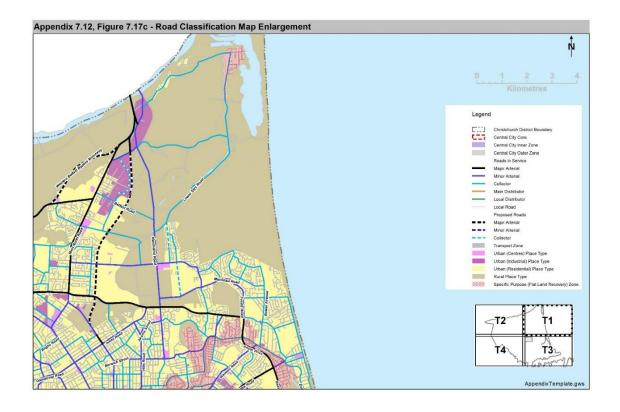


Independent Hearings Panel

Christchurch Replace





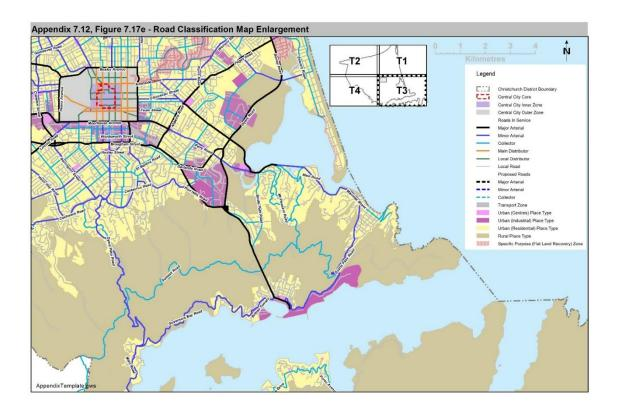


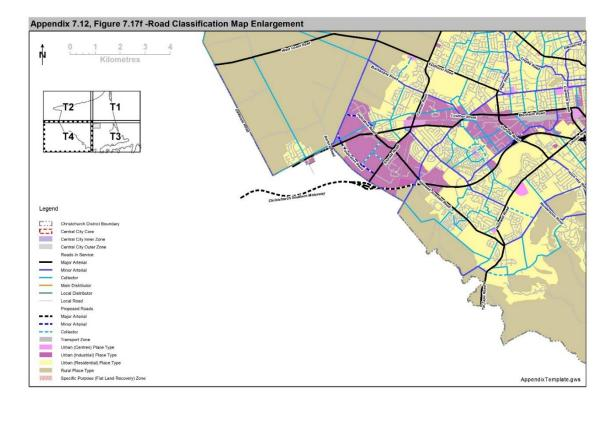
Appendix 7.12, Figure 7.17d - Road Classification Map Enlargement

149

Independent Hearings Panel

Christchurch Replacement District Plan





Independent Hearings Panel

Christchurch Replacement District Plan

Road	Classification
Acheson Avenue (Emmett Street – Hills Road)	Collector
Aidanfield Drive (Halswell Road – Wigram Road)	Collector
Akaroa Street (Briggs Road-Hills Road)	Minor arterial
Aldwins Road (Ferry Road – Linwood Avenue)	Major arterial
Alvaston Drive (Patterson Terrace – Halswell Junction Road)	Collector
Ambleside Drive (Grahams Road Kendal Avenue)	Collector
Amyes Road (Shands Road – Springs Road)	Minor arterial
Annex Road (Blenheim Road-Birmingham Drive)	Collector
Antigua Street (Moorhouse Avenue – Broughton Street)	Collector
Antigua Street (Tuam Street-St Asaph Street)	Local Distributor Street
Anzac Drive (Travis Road – Bexley Road)	Major Arterial
Apsley Drive (Withells Road – Cutts Road)	Collector
Armagh Street (Cranmer Square (east side)-Colombo Street)	Local Distributor Street
Armagh Street (Montreal Street-Cranmer Square (east side))	Main Distributor Street
Athol Terrace (Brodie Street-Peer Street)	Collector
Avondale Road (Breezes Road-New Brighton Road)	Collector
Avonhead Road (Yaldhurst Road-Russley Road)	Collector
Avonside Drive (Fitzgerald Avenue-Linwood Avenue)	Minor arterial
Avonside Drive (Swanns Road-Retreat Road West)	Collector
Avonside Drive (Retreat Road East-Wainoni Road)	Minor Arterial
Awatea Road (Springs Road – Dunbars Road)	Minor Arterial
Aylesford Street (Westminster Street – Hills Road)	Collector
Aynsley Terrace (Opawa Road – Garlands Road)	Collector
Balcairn Street (Hindness St – Revell Street)	Collector

Road	Classification
Barbadoes Street (Bealey Avenue Warrington Street)	Collector
Barbadoes Street (Bealey Avenue-Moorhouse Avenue)	Main Distributor Street
Barrington Street (Jerrold Street South-Cashmere Road)	Minor arterial
Barrington Street (Jerrold Street South-Lincoln Road)	Major arterial
Barters Road (Waterloo Road-Main South Road)	Minor arterial
Bassett Street (Travis Road – New Brighton Road)	Minor arterial
Beach Road (Frosts Road-Marine Parade)	Collector
Beach Road, Akaroa (Rue Lavaud – Rue Jolie)	Collector
Bealey Avenue (Park Terrace-Fitzgerald Avenue)	Major arterial
Belfast Road (Main North Road-Marshland Road)	Collector
Belleview Terrace (Major Hornbrook Road-Mt Pleasant Road)	Collector
Beresford Street (Hardy Street-Marine Parade)	Collector
Berwick Street (Cranford Street-Forfar Street)	Minor arterial
Bexley Road (Anzac Drive-Breezes Road)	Major arterial
Birdwood Avenue (Eastern Terrace – Sandwich Road)	Collector
Birmingham Drive (Annex Road-Wrights Road)	Minor arterial
Blakes Road (Belfast Road – Radcliffe Road)	Collector
Blenheim Road (Main South Road-Moorhouse Ave)	Major arterial
Blighs Road (Wairakei Road-Papanui Road)	Collector
Blighs Road (Wairakei Road-Idris Road)	Collector
Bowenvale Avenue Bridge (Centaurus Road – Eastern Avenue)	Collector
Bower Avenue (New Brighton Road-Broadhaven Avenue)	Collector
Bowhill Road (Palmers Road-Marine Parade)	Collector
Breens Road (Wairakei Road-Harewood Road)	Collector
Breezes Road (Avondale Road-Pages Road)	Collector

Independent Hearings Panel Christchurch Replacement Dist

Road	Classification
Breezes Road (Pages Road-Bexley Road)	Minor arterial
Bridge Street (Bexley Road-Estuary Road)	Minor arterial
Bridge Street (Estuary Road- Marine Parade)	Collector
Bridle Path Road (Main Road-Tunnel Road)	Collector
Briggs Road (Innes Road – Akaroa Street)	Collector
Briggs Road (Akaroa Street-Marshland Road)	Minor arterial
Brittan Terrace (Simeon Quay – Park Terrace)	Minor arterial
Broadhaven Avenue (Queenspark Drive-Bower Avenue)	Collector
Brodie Street (Parkstone Avenue – Athol Terrace)	Collector
Brougham Street (Simeon Street – Opawa Road) (Southeast of Heathcote River)	Major arterial
Buchanans Road (Racecourse Road-Pound Rd)	Minor arterial
Buchanans Road (Pound Rd – Old West Coast Road)	Collector
Buckleys Road (Linwood Avenue – Rudds Road)	Major arterial
Burlington Street (Huxley Street – Brougham Street)	Minor arterial
Burnbrae Street (Tennyson Street – St Martins Road)	Collector
Burwood Road (Lake Terrace Road – Mairehau Road)	Collector
Burwood Road (Mairehau Road – Waitikiri Drive Road)	Minor arterial
Byron Street (Colombo Street-Waltham Road)	Collector
Cambridge Terrace (Gloucester Street-Cashel Street)	Main Distributor Street
Candys Road (Sabys Road-Halswell Road)	Minor arterial
Carlton Mill Road (Harper Avenue-Rossall Street)	Minor arterial
Carmen Road (Main South Road-Masham Road)	Major arterial
Cashel Street (Linwood Avenue – Fitzgerald Avenue)	Collector
Cashmere Road (Kennedys Bush Road-Hendersons Road)	Collector
Cashmere Road (Hendersons Road-Colombo Street)	Minor arterial

Road	Classification
Caspian Street (Ebbtide Street-Rockinghorse Road)	Collector
Caulfield Avenue (Murphys Road – Hamill Road)	Collector
Cavendish Road (Northcote Road-Veitches Road)	Collector
Cavendish Road (Grampian Street-Styx Mill Road)	Collector
Centaurus Road (Colombo Street-Port Hills Road)	Major arterial
Chapmans Road (Port Hills Road-Cumnor Terrace)	Collector
Charteris Bay Road (Governors Bay Teddington Road – Marine Drive)	Collector
Chattertons Road (McLeans Island Road-West Coast Road)	Collector
Checketts Avenue (Ensign Street – Wales Street)	Collector
Christchurch Akaroa Road (Selwyn District Boundary – Woodills Road)	Major arterial
Clarence Street (Riccarton Road – Blenheim Road)	Minor arterial
Clarence Street (Blenheim Road – Whiteleigh Avenue)	Major arterial
Claridges Road (Gardiners Road-Grampian Street)	Collector
Clyde Road (Riccarton Road-Greers Road)	Collector
Cobham Street (Barrington Street – Lyttelton Street	Collector
Colombo Street (Bealey Avenue-Gloucester Street)	Local Distributor Street
Colombo Street (Centaurus Road-Brougham Street)	Minor arterial
Colombo Street (Brougham Street-Moorhouse Avenue)	Collector
Colombo Street (Lichfield Street-Moorhouse Avenue)	Local Distributor Street
Condell Avenue (Greers Road-Blighs Road)	Collector
Connaught Drive (Halswell Junction Road – Produce Place)	Collector
Coronation Street (Barrington Street-Selwyn Street)	Collector
Corsair Drive (Springs Road – Kittyhawk Avenue)	Collector
Courtenay Street (Trafalgar Street-Westminster Street)	Collector
Cranford Street (Edgeware Road-Innes Road)	Minor arterial

Road	Classification
Cranford Street (Innes Road-Proposed Northern Arterial Extension)	Major arterial
Cranford Street (Proposed Northern Arterial Extension –Main North Road)	Minor arterial
Cranmer Square (east side) (Kilmore Street-Armagh Street)	Main Distributor Street
Cresswell Avenue (Gayhurst Road-westwards-New Brighton Road)	Collector
Creyke Road (Clyde Road-Ilam Road)	Minor arterial
Croydon Street (Southhampton Street – Huxley Street)	Collector
Cumnor Terrace (Maunsell Street-Chapmans Road)	Collector
Curletts Road (Halswell Road-Yaldhurst Road)	Major arterial
Curries Road (Port Hills Road-Maunsell Street)	Collector
Cuthberts Road (Ruru Road-Breezes Road)	Collector
Cutts Road (Yaldhurst Road-Woodbury Street	Collector
Daniels Road (Main North Road-Grimseys Road)	Collector
Dawsons Road (Jones Road-West Coast Road)	Minor arterial
Deans Avenue (Moorhouse Avenue-Harper Avenue)	Major arterial
Disraeli Street (Selwyn Street-Orbell Street)	Collector
Dunbars Road (Awatea Road-Halswell Road)	Minor arterial
Dunbars Road (Awatea Road Wigram Road)	Collector
Durham Street North (Bealey Avenue-Gloucester Street)	Main Distributor Street
Durham Street North (Bealey Avenue-Springfield Road)	Collector
Durham Street South (Brougham Street-Moorhouse Avenue)	Minor arterial
Durham Street South (Cashel Street-Moorhouse Avenue)	Main Distributor Street
Dyers Pass Road (Colombo Street-Governors Bay Road)	Minor arterial
Dyers Road (Ferry Road-Breezes Road)	Major arterial
Eastern Terrace (Birdwood Avenue-Bowenvale Bridge)	Collector
Ebbtide Street (Estuary Road-Caspian Street)	Collector

Road	Classification
Edgeware Road (Springfield Road-Hills Road)	Collector
Emmett Street (Briggs Road – Shirley Road)	Collector
Ensign Street (Checketts Avenue – Lillian Street)	Collector
Ensors Road (Brougham Street-Ferry Road)	Major arterial
Ensors Road (Fifield Terrace-Brougham Street)	Collector
Epsom Road (Racecourse Road-Main South Road)	Collector
Estuary Road (Jervois Street – Ebbtide Street	Collector
Evans Pass Road (Summit Road Wakefield Avenue)	Minor arterial
Farquhars Road (Main North Road-Grimseys Road)	Collector
Farrington Avenue (Wairakei Road-Harewood Road)	Collector
Fendalton Road (Clyde Road-Deans Avenue)	Major arterial
Ferry Road (Fitzgerald Avenue-Moorhouse Avenue)	Collector
Ferry Road (Aldwins Road-Humphreys Drive)	Minor arterial
Ferry Road (Moorhouse Avenue-Aldwins Road)	Major arterial
Ferry Road (Humphreys Drive-St Andrews Hill Road)	Major arterial
Ferry Road (St Asaph Street-Fitzgerald Avenue)	Local Distributor Street
Fitzgerald Avenue (Bealey Avenue-Moorhouse Avenue)	Major arterial
Forfar Street (Winton Street – Warrington Street)	Collector
Frankleigh Street (Lyttelton Street-Barrington Street)	Minor arterial
Frosts Road (Beach Road-Travis Road)	Minor arterial
Gamblins Road (Wilsons Road-St Martins Road)	Collector
Gardiners Road (Johns Road-Harewood Road)	Collector
Garlands Road (Aynsley Terrace-Opawa Expressway)	Collector
Garlands Road (Opawa Expressway-Rutherford Street)	Major arterial
Gasson Street (Brougham Street-Moorhouse Avenue)	Minor arterial

Independent Hearings Panel Christchurch Replacement Dis

Road	Classification
Gayhurst Road (Cresswell Avenue-Avonside Drive)	Collector
Gebbies Pass Road (Governors Bay Teddington Road – Christchurch Akaroa Road)	Minor arterial
Gilberthorpes Road (Waterloo Road-Buchanans Road)	Collector
Gladstone Quay (Norwich Quay – Cashin Quay)	Major arterial
Glandovey Road (Fendalton Road-Idris Road)	Collector
Glandovey Road (Idris Road-Rossall Street)	Minor arterial
Glenstrae Road (McCormacks Bay Road – Monks Spur Road)	Collector
Gloucester Street (Colombo Street-Madras Street)	Local Distributor Street
Gloucester Street (Fitzgerald Avenue – Gayhurst Road)	Collector
Gloucester Street (Latimer Square (east side)-Fitzgerald Avenue)	Local Distributor Street
Gloucester Street (Madras Street-Latimer Square (east side))	Main Distributor Street
Gloucester Street (Rolleston Avenue-Oxford Terrace)	Local Distributor Street
Glovers Road (Halswell Road-Kennedys Bush Road)	Collector
Goulding Avenue (Main South Road – Shands Road)	Collector
Governors Bay Road (Park Terrace Dyers Pass Road)	Minor arterial
Governors Bay Teddington Road (Main Road, Governors Bay Gebbies Pass Road)	Minor arterial
Grahams Road (Avonhead Road – Waimairi Road)	Collector
Grahams Road (Waimairi Road-Greers Road)	Minor arterial
Grampian Street (Veitches Road-Claridges Road)	Collector
Greers Road (Grahams Road-Sawyers Arms Road)	Minor arterial
Greers Road (Waimairi Road-Grahams Road)	Collector
Grimseys Road (Queen Elizabeth II Drive Farquhars Road)	Collector
Guildford Street (Greers Road-Grahams Road)	Collector
Hackthorne Road (Cashmere Road - Pentre Terrace)	Collector
Hagley Avenue (Riccarton Avenue-St Asaph Street)	Main Distributor Street

Road	Classification
Hagley Avenue (St Asaph Street-Selwyn Street)	Local Distributor Street
Halswell Junction Road (Main South Road -Foremans Road)	Minor arterial
Halswell Junction Road (Main South Road-Halswell Road)	Major arterial
Halswell Road (Curletts Road-Old Tai Tapu Road)	Major arterial
Hamill Road (Halswell Junction Road – Caulfield Avenue)	Collector
Hammersley Avenue (Quinns Road – Marshland Road)	Collector
Hampshire Street (Wainoni Road – Breezes Road)	Collector
Hansons Lane (Riccarton Road-Blenheim Road)	Collector
Harbour Road (Kainga Road – Lower Styx Road)	Collector
Harewood Road (Orchard Road – Johns Road)	Collector
Harewood Road (Papanui Road-Johns Road)	Minor arterial
Hargood Street (Ferry Road-Linwood Avenue)	Collector
Harman Street (Lincoln Road- Selwyn Street)	Collector
Harper Avenue (Deans Avenue-Bealey Avenue)	Major arterial
Harrow Street (Olliviers Road-Aldwins Road)	Collector
Hawke Street (New Brighton Road-Marine Parade)	Collector
Hawkins Road (Radcliffe Road – Quaids Road)	Collector
Hay Street (Linwood Avenue-Ruru Road)	Collector
Hayton Road (Symes Road – Wigram Road)	Collector
Heaton Street (Strowan Road-Papanui Road)	Collector
Heberden Avenue (Nayland Street-Scarborough Road)	Collector
Hendersons Road (Halswell Road-Sparks Road)	Collector
Hendersons Road (Sparks Road - Cashmere Road)	Collector
Hereford Street (Fitzgerald Avenue-Linwood Avenue)	Minor arterial
Hereford Street (Latimer Square (east side)-Fitzgerald Avenue)	Local Distributor Street

Road	Classification
Hereford Street (Madras Street-Latimer Square (east side))	Main Distributor Street
Hereford Street (Rolleston Avenue-Madras Street)	Local Distributor Street
Highsted Road (Harewood Road-Styx Mill Road)	Collector
Hills Road (Whitmore Street – Innes Road)	Minor arterial
Hindness St (Dunbars Road – Balcairn Street)	Collector
Holmwood Road (Fendalton Road-Rossall Street)	Collector
Hoon Hay Road (Halswell Road-Cashmere Road)	Minor arterial
Humphreys Drive (Linwood Avenue-Ferry Road)	Major arterial
Huxley Street (Colombo Street-Burlington Street)	Minor arterial
Huxley Street (Croydon Street – Burlington Street)	Collector
Idris Road (Fendalton Road-Wairakei Road)	Minor arterial
Idris Road (Wairakei Road - Blighs Road)	Collector
Ilam Road (Riccarton Road-Wairakei Road)	Collector
Innes Road (Papanui Road-Queen Elizabeth II Drive)	Minor arterial
Inwoods Road (Broadhaven Avenue-Mairehau Road)	Collector
Jarnac Boulevard (Buchanans Road – Millesimes Way)	Collector
Jeffreys Road (Clyde Road-Idris Road)	Collector
Jerrold Street North (Collins Street-Barrington Street)	Major arterial
Jerrold Street South (Collins Street-Barrington Street)	Major arterial
Johns Road (Harewood Road-Main North Road)	Major arterial
Jones Road (Railway Terrace Dawsons Road)	Collector
Kahu Road (Kotare Street-Straven Road)	Minor arterial
Kainga Road (Main North Road-Harbour Road)	Collector
Kendal Avenue (Memorial Avenue-Wairakei Road)	Collector
Kennedys Bush Road (Glovers Road-Cashmere Road)	Collector

Road	Classification
Kensington Avenue (Innes Road – Westminster Street)	Collector
Kerrs Road (Pages Road-Wainoni Road)	Minor arterial
Keyes Road (Bowhill Road-Hawke Street)	Collector
Kilburn Street (Greers Road-Farrington Avenue)	Collector
Kilmarnock Street (Deans Avenue-Straven Road)	Minor arterial
Kirk Road (West Coast Road-Main South Road)	Collector
Kittyhawk Avenue (The Runway – Corsair Drive)	Collector
Kotare Street (Clyde Road-Kahu Road)	Minor arterial
Lake Terrace Road (Marshland Road-New Brighton Road)	Collector
Langdons Road (Greers Road-Main North Road)	Collector
Latimer Square (east side)	Main Distributor Street
Lichfield Street (Durham Street-Manchester Street)	Local Distributor Street
Lillian Street (Ensign Street – Halswell Road)	Collector
Lincoln Road (Moorhouse Avenue-Whiteleigh Avenue)	Minor arterial
Lincoln Road (Whiteleigh Avenue-Curletts Road)	Major arterial
Linwood Avenue (Avonside Drive-Aldwins Road)	Minor arterial
Linwood Avenue (Aldwins Road – Humphreys Drive)	Major arterial
Locksley Avenue (McBratneys Road-New Brighton Road)	Collector
Lodestar Avenue (Hayton Road – Stark Drive)	Collector
Long Bay Road (Summit Road – Christchurch Akaroa Road	Collector
Lower Styx Road (Marshland Road-Harbour Road)	Collector
Lowther Street (Racecourse Road – Main South Road)	Minor arterial
Lyttelton Street (Lincoln Road-Rose Street)	Collector
Maces Road (Cuthberts Road-Dyers Road)	Collector
Madras Street (Bealey Avenue – Winton Street)	Collector

Independent Hearings Panel Christchurch Replacement Dis

Road	Classification
Madras Street (Bealey Avenue-Gloucester Street)	Main Distributor Street
Madras Street (Hereford Street-Moorhouse Avenue)	Main Distributor Street
Magdala Place (Birmingham Drive – Proposed Bridge Link to Wigram Road)	Minor arterial
Maidstone Road (Waimairi Road-Withells Road)	Collector
Maidstone Road (Ilam Road - Waimairi Road)	Minor arterial
Main North Road (Northcote Road – Dickeys Road)	Major arterial
Main North Road (Cranford Street –Northcote Road)	Minor arterial
Main North Road (Dickeys Road – Waimakariri District Boundary)	Minor arterial
Main Road (McCormacks Bay Road West The - Esplanade)	Minor arterial
Main Road (St Andrews Hill Road-McCormacks - Bay Road west)	Major arterial
Main Road, Governors Bay (Dyers Pass Road – Governors Bay Teddington Road)	Minor arterial
Main South Road (Blenheim Road – Selwyn District Boundary)	Major arterial
Main South Road (Riccarton Road-Blenheim Road)	Minor arterial
Mairehau Road (Marshland Road – Frosts Road)	Minor arterial
Major Hornbrook Road (Belleview Terrace-St Andrews Hill Road)	Collector
Malcolm Avenue (Eastern Terrace – Colombo Street)	Collector
Manchester Street (Bealey Avenue – Edgeware Road)	Collector
Manchester Street (Bealey Avenue-Moorhouse Avenue)	Local Distributor Street
Mandeville Street (Riccarton Road – Blenheim Road)	Collector
Marine Drive (Charteris Bay Road – Waipapa Avenue)	Collector
Marine Parade (Bridge Street-Beach Road)	Collector
Marriner Street (Wakefield Avenue – Main Road)	Minor arterial
Marshland Road (Shirley Road – Main North Road)	Minor arterial
Marshs Road (Main South Road – Springs Road) ¹	Minor arterial
Marshs Road (Springs Road – Whincops Road)	Collector

Road	Classification
Martindales Road (Port Hills Road-Bridle Path Road)	Collector
Masham Road (Yaldhurst Road-Carmen Road)	Major arterial
Matipo Street (Riccarton Road-Blenheim Road)	Collector
Matipo Street (Blenheim Road – Wrights Road	Minor arterial
Maunsell Street (Tanner Street – Cumnor Terrace)	Collector
McBratneys Road (River Road-Locksley Avenue)	Collector
McCormacks Bay Road (Main Road (west) Main Road (east))	Collector
McFaddens Road (Rutland Street-Cranford Street)	Collector
McGregors Road (Ruru Road-Rudds Road)	Collector
McLeans Island Road (Johns Road-Proposed Pound Road deviation)	Minor arterial
McLeans Island Road (Proposed Pound Road deviation– Chattertons Road)	Collector
McMahon Drive (Aidanfield Drive – Dunbars Road)	Collector
Memorial Avenue (Clyde Road-Orchard Road)	Major arterial
Merrin Street (Avonhead Road-Withells Road)	Collector
Middleton Road (Blenheim Road-Riccarton Road)	Collector
Milton Street (Barrington Street-Colombo Street)	Minor arterial
Moncks Spur Road (Mt Pleasant Road-Glenstrae Road)	Collector
Montreal Street (Armagh Street-Moorhouse Avenue)	Main Distributor Street
Montreal Street (Bealey Avenue-Kilmore Street)	Main Distributor Street
Montreal Street (Brougham Street Moorhouse Avenue)	Minor arterial
Moorhouse Avenue (Deans Avenue-Ferry Road)	Major arterial
Mt Pleasant Road (Main Road Summit Road)	Collector
Mustang Avenue (Awatea Road – Corsair Drive)	Collector
Nayland Street (Wakefield Avenue-Heberden Avenue)	Collector
New Brighton Road (Marshland Road-Avondale Road)	Minor arterial

Road	Classification
New Brighton Road (Avondale Road Pages Road)	Collector
Nicholls Road (Halswell Junction Road – Halswell Road)	Collector
Normans Road (Strowan Road-Papanui Road)	Collector
North Avon Road (Whitmore Street-River Road)	Collector
North Parade (North Avon Road-Shirley Road)	Collector
Northcote Road (Greers Road-Main North Road)	Major arterial
Northern Motorway and Connectors (Waimakariri District Boundary-Dickeys Road)	Major arterial
Northwood Boulevard (Main North Road – Springbrook Lane)	Collector
Norwich Quay (Tunnel Road – Gladstone Quay)	Major arterial
Norwood Street (Sandwich Road – Tennyson Street)	Collector
Nottingham Avenue (Wales Street – Patterson Terrace)	Collector
Nursery Road (Tuam Street – Ferry Road)	Collector
Old West Coast Road (Chattertons Road- West Coast Road)	Collector
Opawa Road (Wilsons Road North - Aynsley Terrace)	Collector
Opawa Road (Brougham Street (southeast of the Heathcote River) Port Hills Road)	Major arterial
Orchard Road (Memorial Ave – Wairakei Road)	Collector
Orion Street (Emmett Street – Quinns Road)	Collector
Ottawa Road (Wainoni Road – Pages Road)	Collector
Owles Terrace (Pages Road Union Street)	Collector
Oxford Street (Norwich Quay – Sumner Road)	Minor Arterial
Pages Road (Rudds Road-Anzac Drive)	Major arterial
Pages Road (Anzac Drive – New Brighton Road)	Minor Arterial
Palinurus Road (Dyers Road-Ferry Road)	Major arterial
Papanui Road (Bealey Avenue-Harewood Road)	Minor arterial
Park Terrace (Brittan Terrace – Governors Bay Road)	Minor arterial

Road	Classification
Park Terrace / Rolleston Avenue (Bealey Avenue-Hereford Street)	Local Distributor Street
Parker Street (Waterloo Road-Main South Road)	Collector
Parkhouse Road (Hayton Road-Curletts Road)	Collector
Parkstone Avenue (Avonhead Road-Brodie Street)	Collector
Parnwell Street (Basset Street – Travis Road)	Collector
Patterson Terrace (Nottingham Avenue – Alvaston Drive)	Collector
Peer Street (Waimairi Road-Yaldhurst Road)	Minor arterial
Philpotts Road (Queen Elizabeth II Drive – Innes Road)	Collector
Port Hills Road (Centaurus Road-Opawa Road)	Minor arterial
Port Hills Road (Opawa Road-Tunnel Road)	Major arterial
Port Hills Road (Horotane Valley Road-Martindales Road)	Collector
Pound Road (Waterloo Road-McLeans Island Road)	Minor arterial
Prestons Road (Main North Road-Waitikiri Drive Road)	Minor arterial
Purau Avenue (Waipapa Avenue – Camp Bay Road)	Collector
Putake Drive (Mairehau Road – Rothesay Road)	Collector
Quaids Road (Hawkins Road - Prestons Road)	Collector
Quaifes Road (Whincops Road – Sabys Road)	Collector
Queen Elizabeth II Drive (Travis Road-Main North Road)	Major arterial
Queenspark Drive (Rothesay Road-Bower Avenue)	Collector
Racecourse Road (Main South Road-Buchanans Road)	Minor arterial
Racecourse Road (Yaldhurst Road-Buchanans Road)	Collector
Radcliffe Road (Hawkins Road – Main North Road)	Collector
Radley Street (Garlands Road-Ferry Road)	Collector
Railway Terrace (Kirk Road-Jones Road)	Collector
Retreat Road (Avonside Drive-Avonside Drive)	Collector
Revell Street (Balcairn Street – Checketts Ave)	Collector
Riccarton Avenue	Main Distributor Street
Riccarton Road (Yaldhurst Road-Riccarton Avenue)	Minor arterial
River Road (North Avon Road-McBratneys Road)	Collector
Rookwood Avenue (Bower Avenue-Bowhill Road)	Collector
Rose Street (Hoon Hay Road-Barrington Street)	Collector
Rossall Street (Glandovey Road-Carlton Mill Road)	Minor arterial

Road	Classification
Rothesay Road (Queenspark Drive –Burwood Road)	Collector
Roydvale Avenue (Avonhead Road Wairakei Road)	Collector
Rudds Road (McGregors Road-Pages Road)	Collector
Rue Jolie (Beach Road, Akaroa – Alymers Valley Road)	Collector
Rue Lavaud (Woodills Road – Beach Road, Akaroa)	Collector
Ruru Road (McGregors Road-Maces Road)	Collector
Russley Road (Johns Road-Yaldhurst Road)	Major arterial
Rutherford Street (Garlands Road-Ferry Road)	Major arterial
Rutland Street (Tomes Road-St Albans Street)	Collector
Sabys Road (Trices Road-Candys Road)	Minor arterial
Sabys Road (Candys Road – Halswell Junction Road)	Collector
Salisbury Street (Park Terrace-Barbadoes Street)	Local Distributor Street
Sandwich Road (Birdwood Avenue – Norwood Street)	Collector
Sawyers Arms Road (Johns Road-Greers Road)	Major arterial
Sawyers Arms Road (Johns Road – Broughs Road)	Minor arterial
Sawyers Arms Road (Northcote Road-Main North Road)	Collector
Scarborough Road (Taylors Mistake Road-Heberden Avenue)	Collector
Scruttons Road (Port Hills Road – Tunnel Road on-ramp)	Major arterial
Selwyn Street (Hagley Avenue-Moorhouse Avenue)	Local Distributor Street
Selwyn Street (Somerfield Street-Hagley Avenue) Collector	
Seymour Street (Main South Road – Shands Road) Collector	
Shakespeare Road (Waltham Road – Wilsons Road North)	Collector
Shands Road (Main South Road-Selwyn District Boundary)	Major arterial
Sherborne Street (Bealey Avenue-Edgeware Road)	Minor arterial
Shirley Road (Hills Road-Marshland Road)	Minor arterial
Simeon Quay (Norwich Quay – Brittan Terrace)	Minor arterial
Somerfield Street (Barrington Street – Colombo Street)	Collector
Southern Motorway and connectors (Simeon Street – Haswell Junction Road)	Major arterial
Southampton Street (Tennyson Street – Croydon Street)	Collector
Sparks Road (Halswell Road-Lyttelton Street)	Minor arterial
Spencerville Road (Main North Road-Lower Styx Road)	Collector
Springfield Road (Durham Street North-St Albans Street)	Collector

Road	Classification		
Springs Road (Main South Road-Selwyn District Boundary)	Minor arterial		
St Albans Street (Papanui Road-Trafalgar Street)	Collector		
St Andrews Hill Road (Main Road-Major Hornbrook Road)	Collector		
St Asaph Street (Hagley Avenue-Fitzgerald Avenue)	Main Distributor Street		
St Martins Road (Fifield Terrace-Centaurus Road)	Collector		
Stanmore Road (Tuam Street-North Avon Road)	Collector		
Straven Road (Fendalton Road-Riccarton Road)	Minor arterial		
Strickland Street (Brougham Street-Colombo Street)	Collector		
Strowan Road (Heaton Street-Wairakei Road)	Minor arterial		
Sturrocks Road (Cavendish Road-Main North Road)	Collector		
Styx Mill Road (Gardiners Road-Main North Road)	Collector		
Summit Road (Evans Pass Road-Selwyn District Boundary (west of Dyers Pass Road)) Collector			
Summit Road (Gebbies Pass Road - Selwyn District Boundary (north of Gebbies Pass Road))	Collector		
Summit Road (Christchurch Akaroa Road – Long Bay Road)	Collector		
Sumner Road (Oxford Street – Evans Pass Road)	Minor arterial		
Sutherlands Road (Cashmere Road – Sparks Road)	Collector		
Swanns Road (Stanmore Road-Avonside Drive)	Collector		
Symes Road (Haytons Road-Main South Road)Collector			
Symes Road (Vickerys Road – Main South Road)	Collector		
Tai Tapu Road (Old Tai Tapu Road-Selwyn District Boundary)	Major arterial		
Tanner Street (Garlands Road – Maunsell Street)	Collector		
Te Korari Street (Prestons Road - Te Aue Street)	Collector		
Te Rito Street (Prestons Road - Urihia Street)	Collector		
Tennyson Street (Colombo Street-Burnbrae Street)	Collector		
The Runway (Awatea Road – Kittyhawk Avenue)	Collector		
The Runway (Stark Drive – Hayton Road)	Collector		
Tomes Road (Rutland Street – Papanui Road)	Collector		
Travis Road (Queen Elizabeth Drive – Anzac Drive)	Major arterial		
Travis Road (Frosts Road-Bower Avenue)	Collector		
Treffers Road (Parkhouse Road-Wigram Road)	Collector		
Trices Road (Sabys Road-Selwyn District Boundary)	Minor arterial		

Road	Classification
Tuam Street (Fitzgerald Avenue-Olliviers Road)	Collector
Tuam Street (Hagley Avenue-Fitzgerald Avenue)	Main Distributor Street
Tunnel Road (Ferry Road-Norwich Quay)	Major arterial
Union Street (Jervois Street-Owles Terrace)	Collector
Veitches Road (Sawyers Arms Road-Cavendish Road)	Collector
Vickerys Road (Pilkington Way – Symes Road)	Collector
Victoria Street	Local Distributor Street
Waimairi Road (Grahams Road-Peer Street)	Minor arterial
Waimairi Road (Peer Street - Riccarton Road)	Collector
Wainoni Road (Kerrs Road-New Brighton Road)	Minor arterial
Wainui Main Road (Christchurch-Akaroa Road – Jubilee Road)	Collector
Waipapa Avenue (Marine Drive – Purau Avenue)	Collector
Wairakei Road (Strowan Road-Grahams Road)	Minor arterial
Wairakei Road (Grahams Road-Orchard Road)	Collector
Wakefield Avenue (Evans Pass Road-Marriner Street)	Minor arterial
Wales Street (Checketts Avenue – Nottingham Avenue)	Collector
Waltham Road (Brougham Street-Moorhouse Avenue)	Major arterial
Waltham Road (Riverlaw Terrace-Brougham Street)	Minor arterial
Warrington Street (Forfar Street-Hills Road)	Minor arterial
Waterloo Road (Racecourse Road-Pound Road)	Collector
Waterloo Road (Pound Road-Barters Road) Minor arterial	
Waterloo Road (Barters Road-Kirk Road)	Collector
West Coast Road (Yaldhurst Road- Selwyn District Boundary)	Major arterial
Westminster Street (Courtenay Street-Hills Road)	Collector
Wharenui Road (Riccarton Road-Blenheim Road)	Collector
Whincops Road (Halswell Junction Road-Marshs Road)	Collector
Whiteleigh Avenue (Clarence Street-Lincoln Road)	Major arterial
Whitmore Street (Bealey Avenue-Hills Road)	Minor arterial
Wickham Street (Maces Road – Dyers Road)	Collector
Wigram Road (Halswell Junction Road-Dunbars Road)	Collector
Wigram Road (Awatea Road – Treffers Road)	Minor arterial
Wilsons Road North (Shakespeare Road-Ferry Road)	Collector
Wilsons Road South (Centaurus Road-Riverlaw Terrace)	Minor arterial

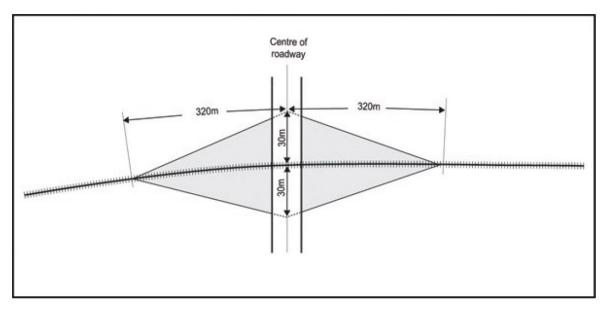
Road	Classification
Withells Road (Yaldhurst Road-Avonhead Road)	Collector
Woodham Road (Avonside Drive Pages Road)	Minor arterial
Woodills Road (Christchurch Akaroa Road – 60 metres east of Old Coach Road (end of State Highway 75))	Major arterial
Woodills Road (60 metres east of Old Coach Road (end of State Highway 75) Rue Lavaud)	Collector
Wooldridge Road (Wairakei Road- Harewood Road)	Collector
Wordsworth Street (Durham Street-Waltham Street)	Collector
Wrights Road (Matipo Street- Birmingham Drive)	Minor arterial
Wrights Road (Birmingham Drive – Lincoln Road)	Collector
Yaldhurst Road (Riccarton Road-Curletts Road)	Minor arterial
Yaldhurst Road (Curletts Road-West Coast Road)	Major arterial

¹ Marshs Road (Shands Road to Main South Road) is a Minor Arterial. However, a new road between Main South Road and Shands Road (north of Marshs Road) is proposed to link with the Pound Road/Barters Road realignment (see the Road Classification maps). It is intended that in future this new road will be a Minor Arterial instead of Marshs Road between Main South Road and Shands Road.

Independent Hearings Panel

Christchurch Replacement District Plan

Appendix 7.13 – Building set backs to level crossings



1. Sight triangles for road/rail level crossings

Figure 7.18: Approach sight triangles for public road/rail level crossings

Notes:

- 3. The 30 metre distance is measured from the closest outside rail.
- 4. Where there is more than one set of railway tracks, then 25 metres is added to the 320 metre distance along the railway track for each additional set of tracks.

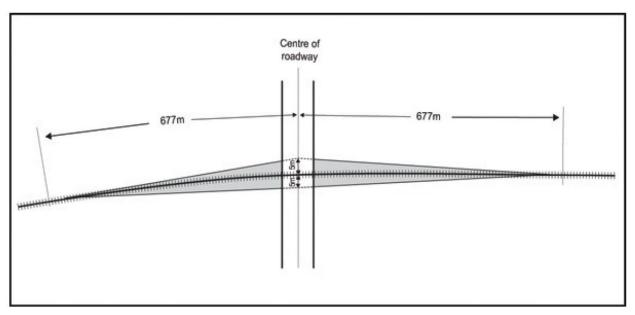


Figure 7.19: Restart sight triangles for public road/rail level crossings

Note:

1. The 5 metre distance is measured from the closest outside rail.

2. Sight triangles for rail siding level crossings

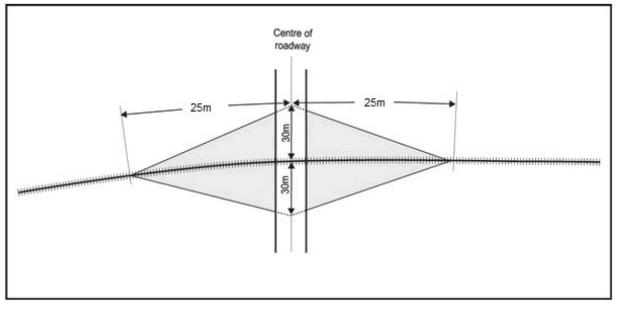


Figure 7.20: Approach sight triangles for public road/rail siding level crossings.

Note:

1. The 30 metre distance is measured from the closest outside rail.

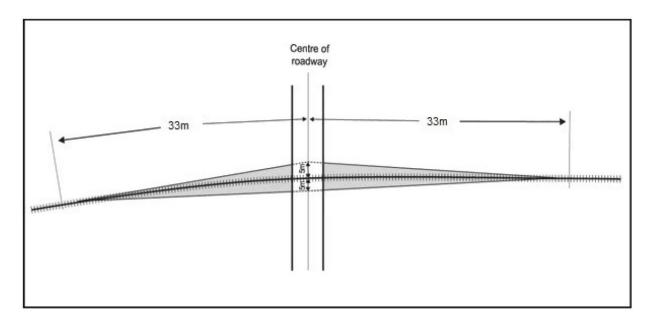


Figure 7.21: Restart sight triangles for public road/rail siding level crossings.

Note:

1. The 5 metre distance is measured from the closest outside rail.

Independent Hearings Panel

Christchurch Rep

Appendix 7.14 – Parking reduction adjustment factors

Table 7.19 Parking reduction adjustment factors

	Factor	Description	Reduction from the minimum parking requirements
Per	mitted reductions (w	ithout the need for a resource consent)	
a.	Public transport accessibility	Located within a 400 metre walk by public road route of a public transport stop served by a public transport service ¹ with a frequency of at least 15 minutes on weekdays between 7am and 6pm.	Between 0-100 metres: 10% reduction per service Between 101m and 200m: 6% reduction per service. Between 201m and 400m: 3% reduction per service. Up to a maximum of 16%.
b.		Located within a 200 metre walk by public road route of a public transport stop served by a public transport service with a frequency of at least 30 minutes on weekdays between 7am and 6pm.	Between 0m and 50m: 5% reduction per service. Between 51m and 125m: 3% reduction per service. Between 126m and 200m: 1% reduction per service. Up to a maximum of 8%
c.	Public parking facility	Located within a 400 metre walk by public road route from an offstreet car park that is available for use by the general public.	Between 0m and 50m: 10% reduction. Between 51m and 200m: 6% reduction. Between 201m and 400m: 2% reduction.
d.	Walking accessibility	Located within a 400 metre walk by public road route of an identified commercial core zone (refer to Chapter 15):	Between 0m and 50m: 15% reduction. Between 51m and 200m: 10% reduction. Between 201m and 400m: 5% reduction.
e.	Access to a Major Cycle Route	Located within 1.2 kilometres of a Major Cycle Route.	Between 0m and 150m: 15% reduction. Between 151m and 600m: 10% reduction. Between 601m and 1,200m: 5% reduction.
f.	Cycle parking	The number of cycle parks (and lockers and showers) provided for the activity exceeds the requirements under Rule 7.4.2.2 (cycle parking requirements).	Cycle parking exceeds requirements by 5% to 10%: 5% reduction. Cycle parking exceeds requirements by more than 10%: 10% reduction.
Red	uctions based on ass	sessment through the resource consent pro	ocess
g.	Mixed-use development	Developments that contain a mix of both residential activities and activities where people are employed at the site.	Up to 5%
h.		There is a pedestrian access way that:	Up to 3%

	Good non- vehicular access to buildings	 is separated from the vehicle access and parking areas, has a direct distance of less than 10m from a footpath on public road reserve to the activity's main building public entrance² 	
		Enable people in wheelchairs or mobility scooters, or who have strollers / prams to have full access to the activity.	Up to 3%
i	Integration with public transport	Activities that include a dedicated indoor waiting area for users of public transport or taxis that is safe, sheltered, attractive, accessible, and comfortable.	Up to 5%
j.	Travel plan	 The activity provides a travel plan that: Includes measures to encourage public transport use Includes measures to encourage walking and cycling Includes ways to make travel by the private car more efficient (such as through car pooling) Sets out a contingency arrangement in case of overflow car parking Describes the ways in which the travel plan will be implemented Includes ways to monitor the effectiveness of the travel plan Includes enforcement measures 	Up to 10%

Notes:

- 1. If the activity satisfies more than one factor then each percentage can be added together to create a combined reduction (for example a 10% suggested reduction + a 5% suggested reduction + a 10% suggested reduction = 25% suggested reduction from the minimum parking requirements).
- 2. If an activity satisfies a factor (g j) it should not automatically be assumed that the entire suggested percentage reduction from the minimum parking requirements should be applied. If an activity only just satisfies a factor then only part of the suggested percentage reduction should be applied. The full suggested percentage reduction should only be applied in cases where the activity substantially satisfies the factor. The exact reduction will be determined through the resource consent application.
- 3. For more information on Travel Plans or to see some examples of incentives to encourage active and/or public transport use, refer to www.transportforchristchurch.govt.nz/travelling-around/travel-planning/.

Independent Hearings Panel

Christchurch Replacement Dis

¹ This public transport service must be an additional public transport service from the one used to achieve the previous factor (a).

² For developments with multiple public entrances, this requirement to provide good pedestrian access applies to both the busiest public entrance and the public entrance closest to the nearest public transport stop.

Appendix 7.15 – Vehicle access to sites fronting more than one street – In Central City

a. If a site fronts more than one street then vehicular access shall only be gained from the most preferred street that the site has frontage to, as shown in Table 7.20, except that, where the higher preference street is a one-way street or is divided by a raised median, a second access point may be gained from the next most preferred street. The vehicle access standard in Appendix 7.15 does not apply to the fire station site (Lot 1 DP53863).

Table 7.20 Location of access (priority ranking)

Rank	Street class
Most Preferred	Local Distributor Street outside the Core
2 nd choice	Local Street outside the Core
3 rd choice	Main Distributor Street outside the Core
4th choice	Arterial Route
5th choice	Local Distributor Street within the Core
6th choice	Local Street within the Core
Least preferred	Main Distributor within the Core

Independent Hearings Panel

Christchurch Replacement Distr